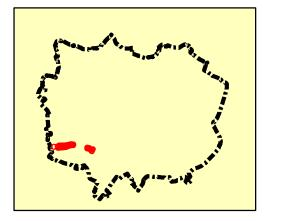


Flood Alerts are used to warn people of the possibility of flooding and encourage them to be alert, stay vigilant and make early preparations. It is issued earlier than a flood warning, to give customers advice notice of the possibility of flooding, but before we are fully confident that flooding in Flood Warning Areas is expected.

Flood Warnings warn people of expected flooding and encourage them to take action to protect themselves and their property.

Some areas may be covered by more than one flood warning area as they may be at risk of flooding from more than one watercourse.

Key Plan



Legend



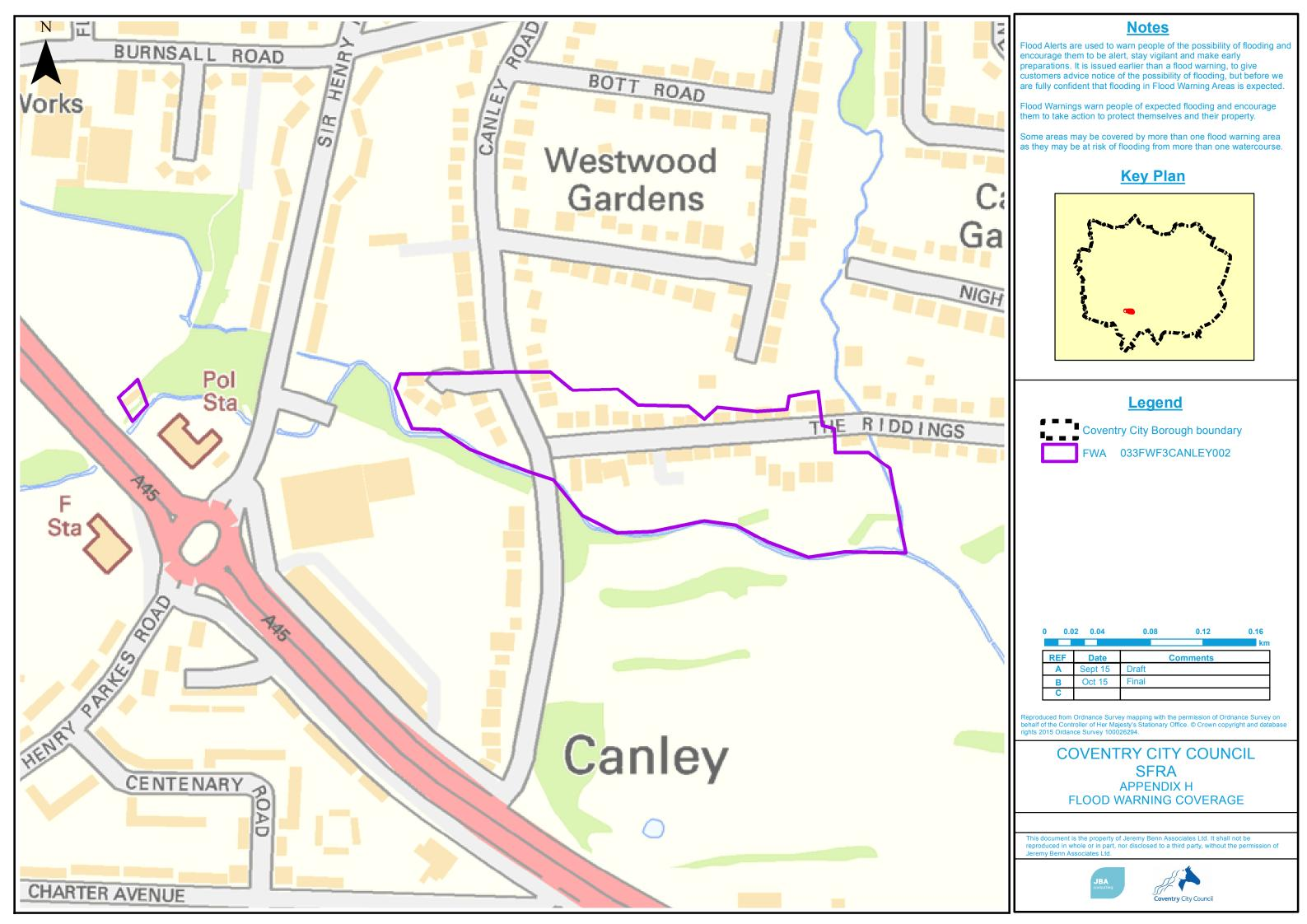
0 0.07	75 0.15	0.3	0.45	0.6	
				km	
REF	Date		Comme	ents	
Α	Sept 15	Draft			
В	Oct 15	Final			
С					

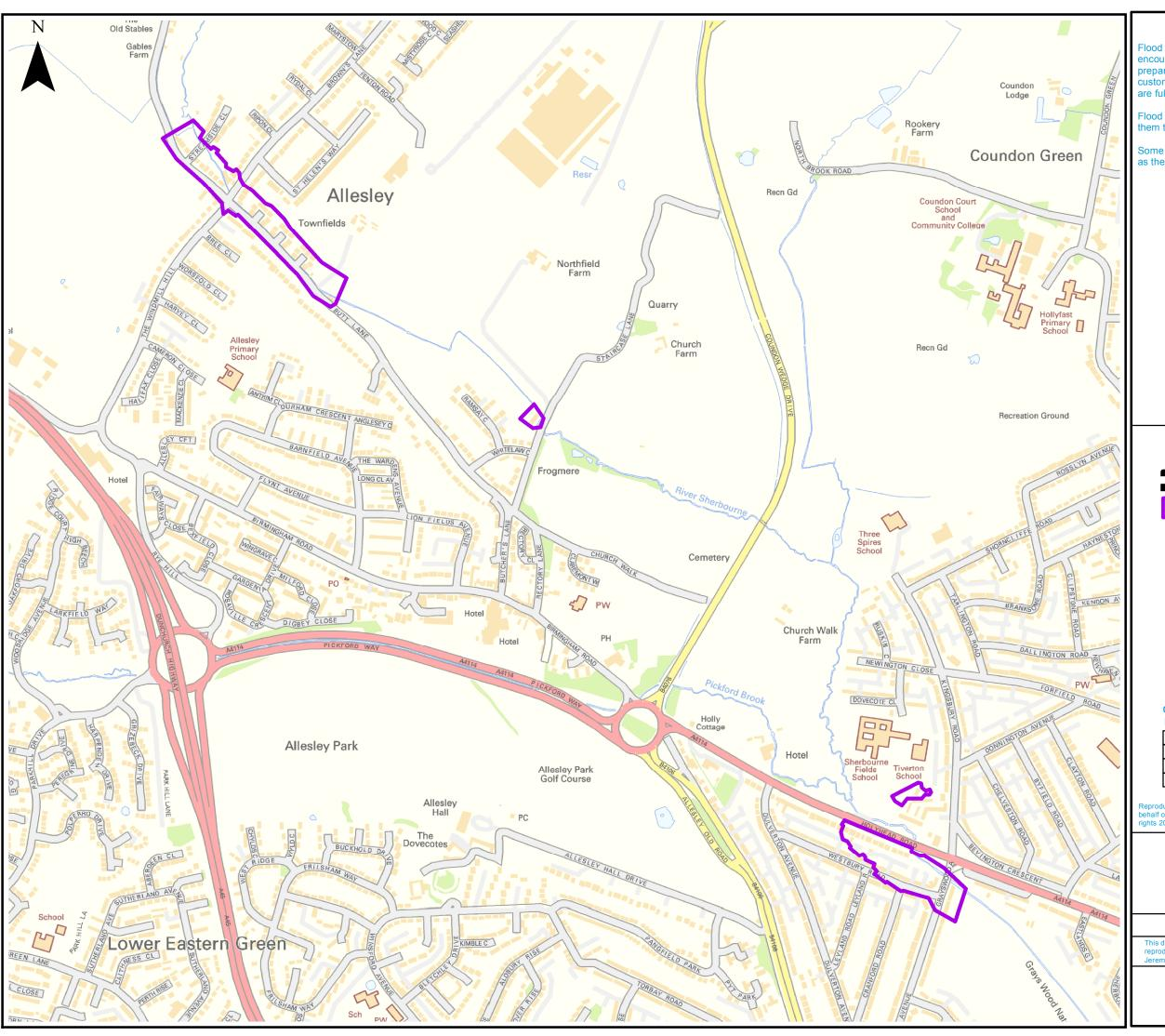
Reproduced from Ordnance Survey mapping with the permission of Ordnance Survey on behalf of the Controller of Her Majesty's Stationary Office. © Crown copyright and database rights 2015 Ordance Survey 100026294.

COVENTRY CITY COUNCIL SFRA APPENDIX H FLOOD WARNING COVERAGE







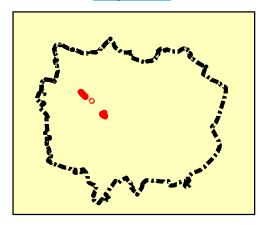


Flood Alerts are used to warn people of the possibility of flooding and encourage them to be alert, stay vigilant and make early preparations. It is issued earlier than a flood warning, to give customers advice notice of the possibility of flooding, but before we are fully confident that flooding in Flood Warning Areas is expected.

Flood Warnings warn people of expected flooding and encourage them to take action to protect themselves and their property.


Some areas may be covered by more than one flood warning area as they may be at risk of flooding from more than one watercourse.

Key Plan



Legend



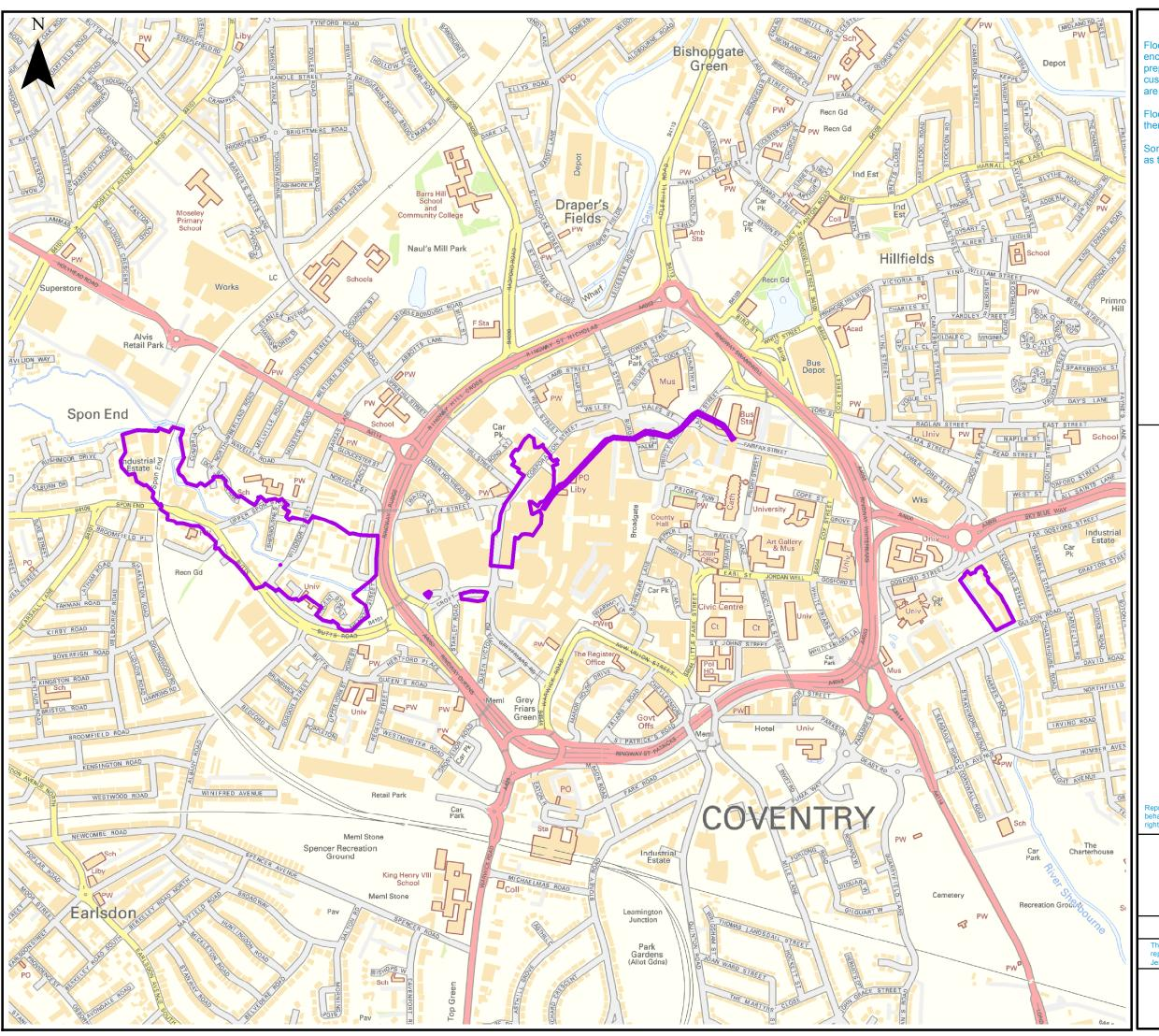


Reproduced from Ordnance Survey mapping with the permission of Ordnance Survey on behalf of the Controller of Her Majesty's Stationary Office. © Crown copyright and database

COVENTRY CITY COUNCIL SFRA APPENDIX H FLOOD WARNING COVERAGE





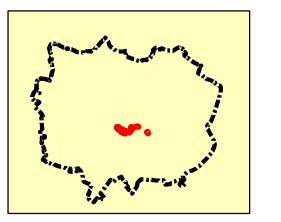


Flood Alerts are used to warn people of the possibility of flooding and encourage them to be alert, stay vigilant and make early preparations. It is issued earlier than a flood warning, to give customers advice notice of the possibility of flooding, but before we are fully confident that flooding in Flood Warning Areas is expected.

Flood Warnings warn people of expected flooding and encourage them to take action to protect themselves and their property.

Some areas may be covered by more than one flood warning area as they may be at risk of flooding from more than one watercourse.

Key Plan



Legend



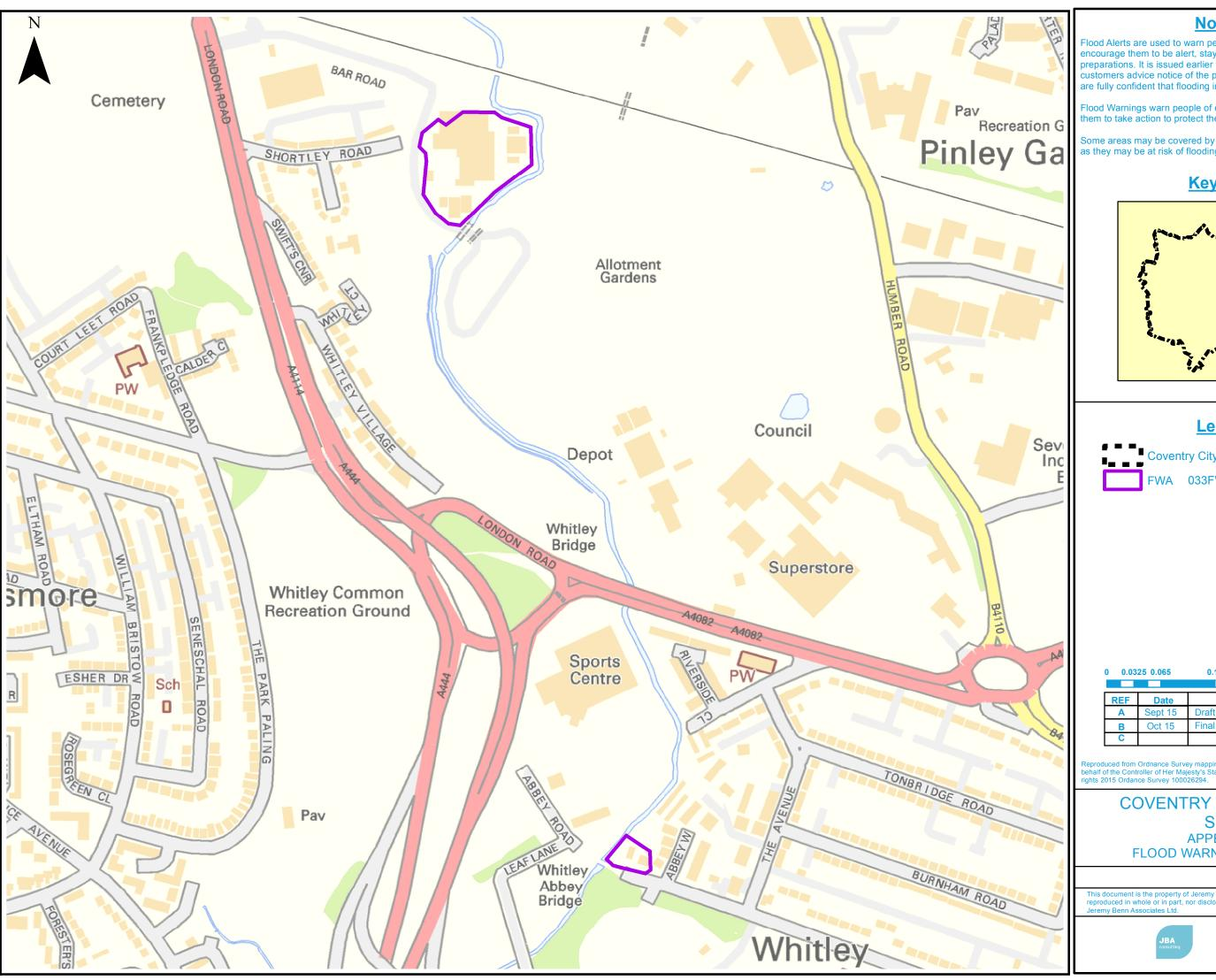


Reproduced from Ordnance Survey mapping with the permission of Ordnance Survey on behalf of the Controller of Her Majesby's Stationary Office. © Crown copyright and database

COVENTRY CITY COUNCIL SFRA APPENDIX H FLOOD WARNING COVERAGE





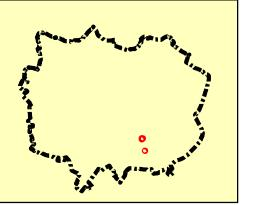


Flood Alerts are used to warn people of the possibility of flooding and encourage them to be alert, stay vigilant and make early preparations. It is issued earlier than a flood warning, to give customers advice notice of the possibility of flooding, but before we are fully confident that flooding in Flood Warning Areas is expected.

Flood Warnings warn people of expected flooding and encourage them to take action to protect themselves and their property.

Some areas may be covered by more than one flood warning area as they may be at risk of flooding from more than one watercourse.

Key Plan



Legend

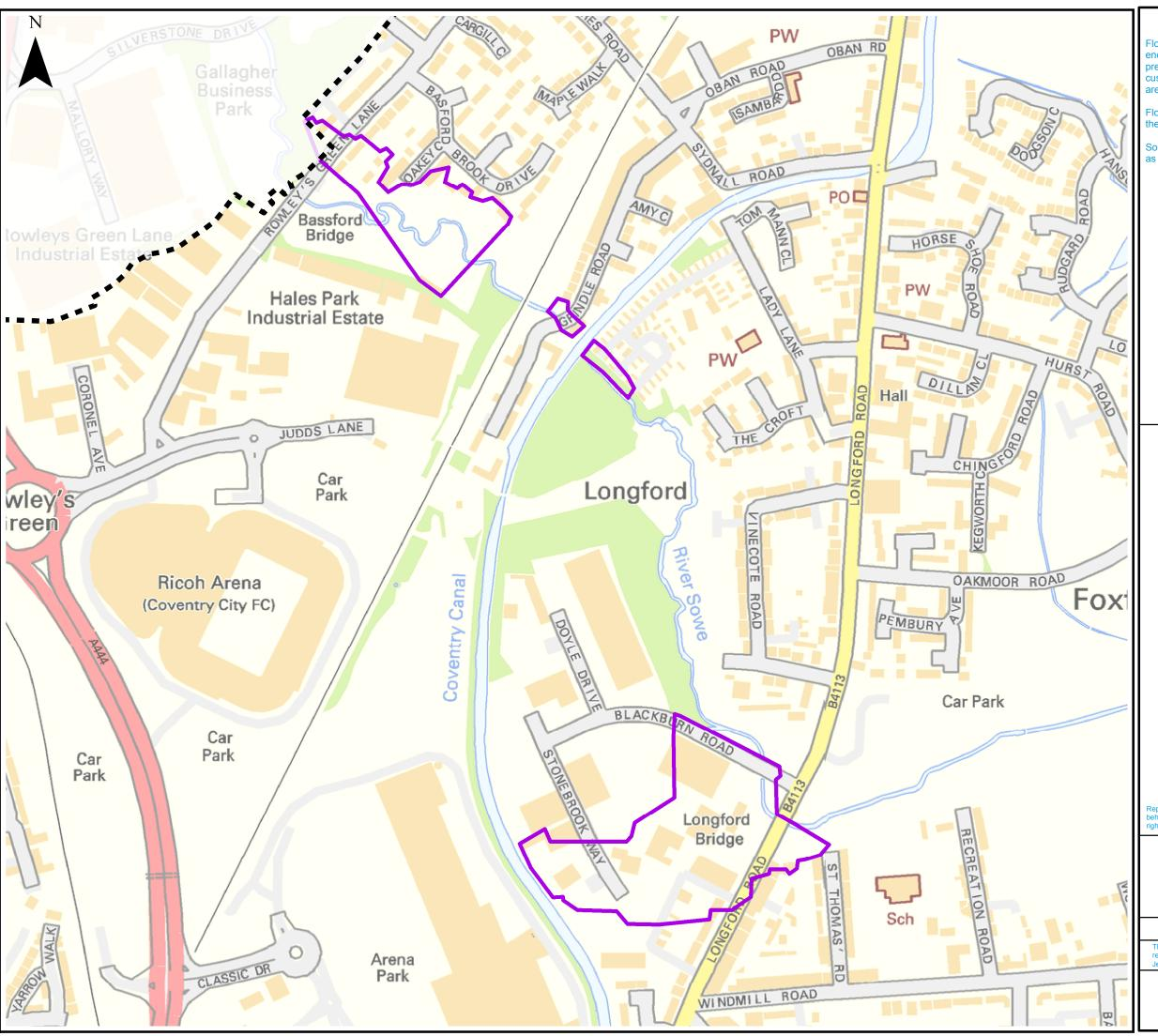


0.0325 0.065		0.13	0.195	0.26
				km
REF	Date	Comments		
Α	Sept 15	Draft		
В	Oct 15	Final		
С				

COVENTRY CITY COUNCIL SFRA APPENDIX H

FLOOD WARNING COVERAGE



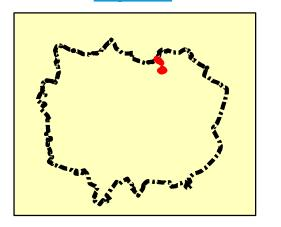


Flood Alerts are used to warn people of the possibility of flooding and encourage them to be alert, stay vigilant and make early preparations. It is issued earlier than a flood warning, to give customers advice notice of the possibility of flooding, but before we are fully confident that flooding in Flood Warning Areas is expected.

Flood Warnings warn people of expected flooding and encourage them to take action to protect themselves and their property.

Some areas may be covered by more than one flood warning area as they may be at risk of flooding from more than one watercourse.

Key Plan



Legend



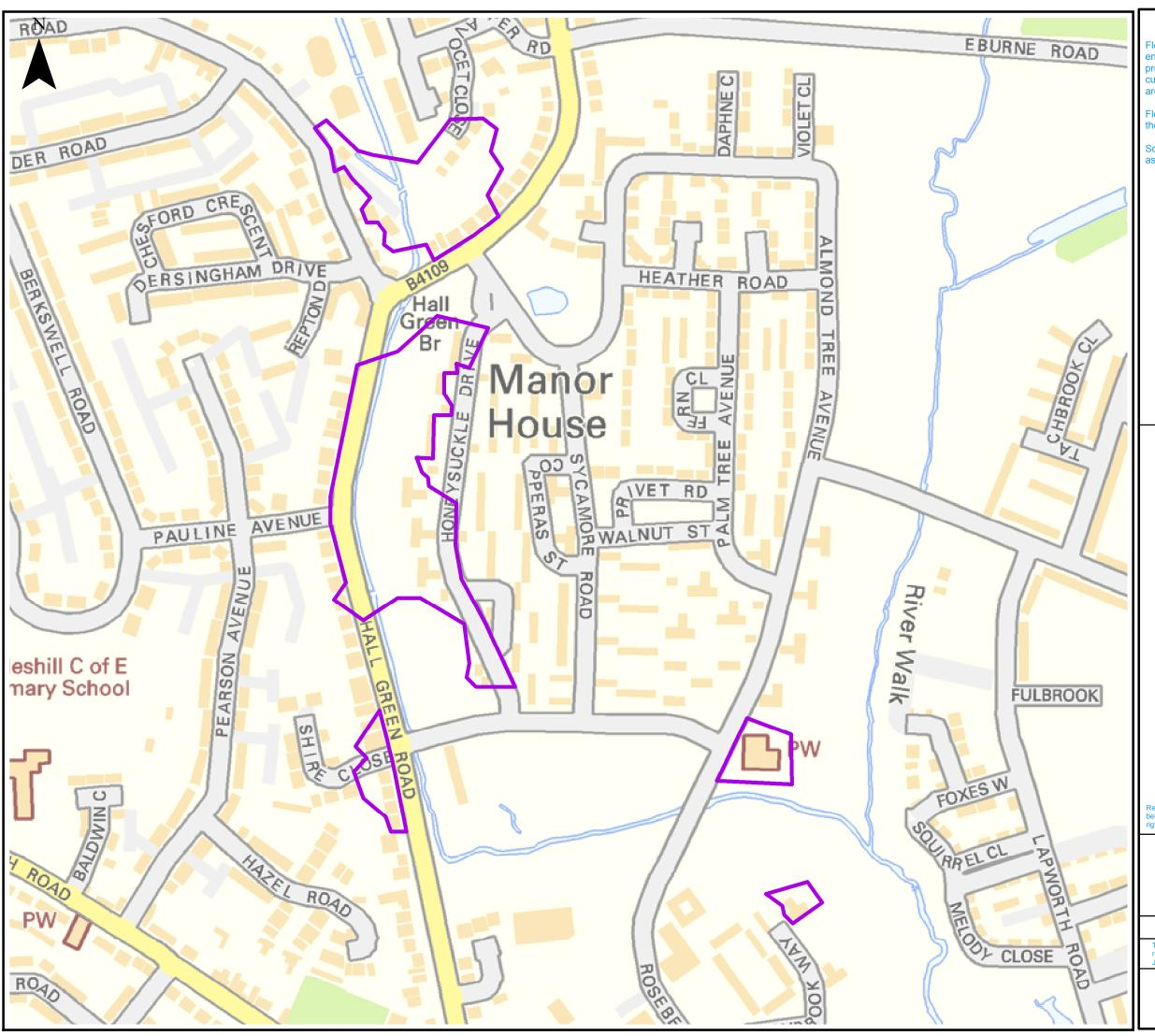
0	0.03	25 0.065	0.13	0.195	0.26
					km
R	EF	Date	Comments		
_	Α	Sept 15	Draft		
	В	Oct 15	Final		
	С				

Reproduced from Ordnance Survey mapping with the permission of Ordnance Survey on behalf of the Controller of Her Majesby's Stationary Office. © Crown copyright and database stable 2015 Ordnance Survey (2005)

COVENTRY CITY COUNCIL SFRA APPENDIX H FLOOD WARNING COVERAGE





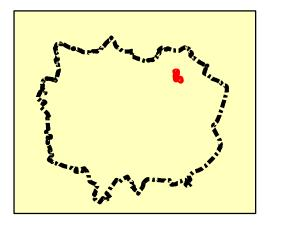


Flood Alerts are used to warn people of the possibility of flooding and encourage them to be alert, stay vigilant and make early preparations. It is issued earlier than a flood warning, to give customers advice notice of the possibility of flooding, but before we are fully confident that flooding in Flood Warning Areas is expected.

Flood Warnings warn people of expected flooding and encourage them to take action to protect themselves and their property.

Some areas may be covered by more than one flood warning area as they may be at risk of flooding from more than one watercourse.

Key Plan



Legend



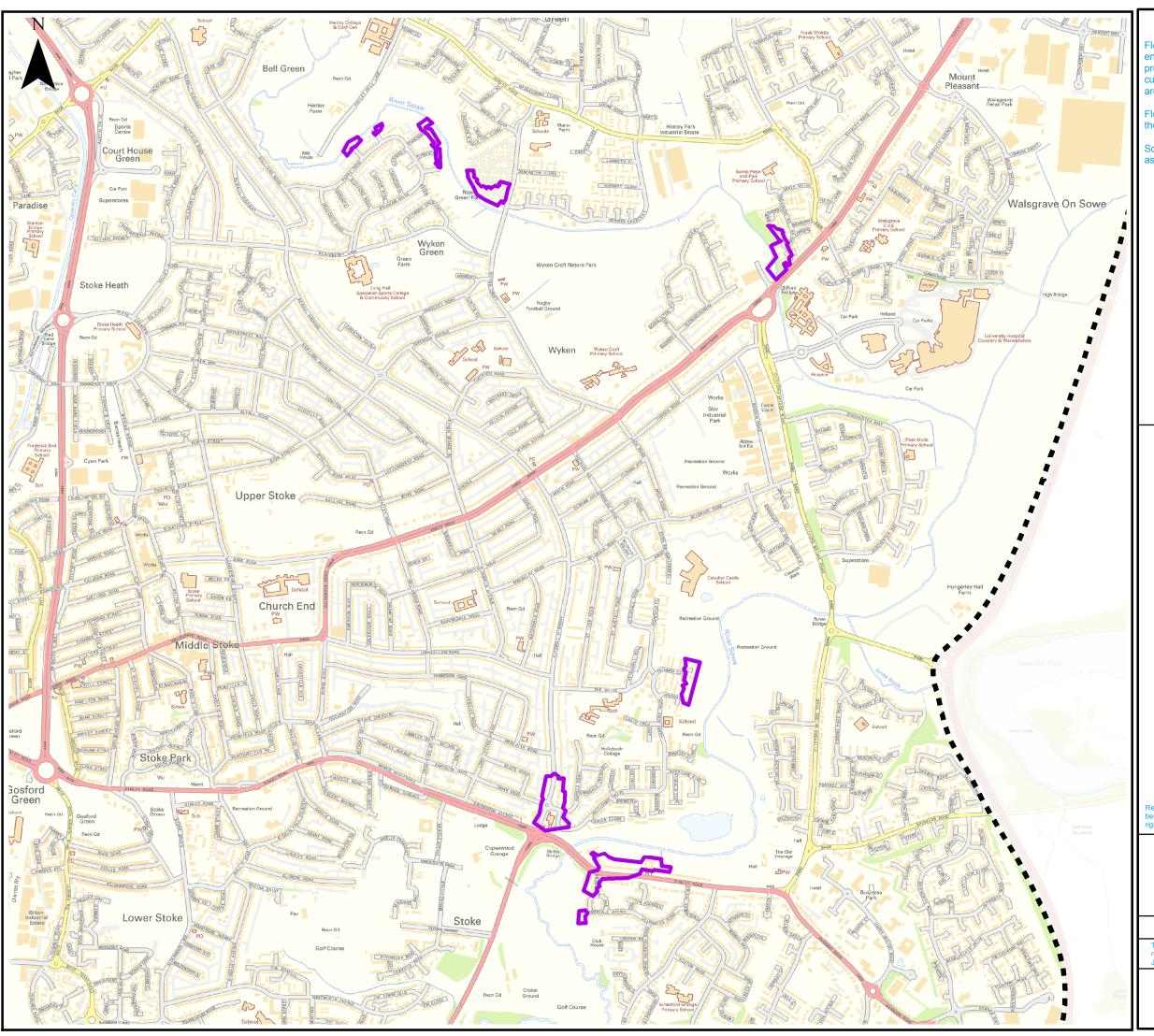
0 0.0225 0.045		0.09	0.135	0.18
				km
REF	Date		Comments	
Α	Sept 15	Draft		
В	Oct 15	Final		
С				

Reproduced from Ordnance Survey mapping with the permission of Ordnance Survey on behalf of the Controller of Her Majesty's Stationary Office. © Crown copyright and database rights 2015 Ordance Survey 100026294.

COVENTRY CITY COUNCIL SFRA APPENDIX H FLOOD WARNING COVERAGE





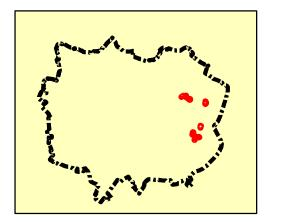


Flood Alerts are used to warn people of the possibility of flooding and encourage them to be alert, stay vigilant and make early preparations. It is issued earlier than a flood warning, to give customers advice notice of the possibility of flooding, but before we are fully confident that flooding in Flood Warning Areas is expected.

Flood Warnings warn people of expected flooding and encourage them to take action to protect themselves and their property.

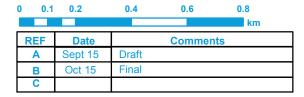
Some areas may be covered by more than one flood warning area as they may be at risk of flooding from more than one watercourse.

Key Plan



Legend





Reproduced from Ordnance Survey mapping with the permission of Ordnance Survey on behalf of the Controller of Her Majesty's Stationary Office. © Crown copyright and database rights 2015 Ordance Survey 100026294.

COVENTRY CITY COUNCIL SFRA APPENDIX H FLOOD WARNING COVERAGE



