| Land Parcel Ref: | KE6 | Main Authority: | Warwick District Council | |
|--|-------------|-----------------|--------------------------|--|
| Parcel Type: | Land Parcel | l | | |
| Purpose 2 - To prevent neighbouring towns merging into one another | | | | |

Issue 2a - Location of parcel and distance between neighbouring settlements

Is the parcel located within an existing settlement?

If no, what is the width of the gap between the settlements at the point that the parcel is intersected?

Score: 0

Notes:

Measured along the northern border of the parcel, the settlements of Baddesley Clinton and Chadwick End are located roughly 7.1km to the west.

| Land Parcel Ref: | KE6 | Main Authority: | Warwick District Council | |
|------------------|-------------|-----------------|--------------------------|--|
| Parcel Type: | Land Parcel | | | |

Purpose 3 - To assist in the safeguarding of the countryside from encroachment

Issue 3a - Significance of existing urbanising influences

1

2

Does the parcel have the characteristics of countryside and/or connect to land with the characteristics of countryside?

Has the parcel already been affected by encroachment of urbanised built development?

| Score: | |
|--------|--|
| Score. | |

Notes:

The parcel contains two farms and a sports centre. Farms are common in the countryside and compliment the rural character of the countryside in the area; the sports centre and its associated car park do not. The sports centre on the eastern edge of the parcel represents encroachment of the countryside by Kenilworth; however, the location of the sports centre right on the existing urban edge of the Kenilworth limits its urbanising influence on the countryside within the rest of the parcel and the wider Green Belt. Indeed, the majority of the land within the parcel is still undeveloped and open.

Issue 3b - Significance of boundaries / features to contain development and prevent encroachment

Are there existing natural or man-made features / boundaries that would prevent encroachment in the long term? (These could be outside the parcel)

Notes:

The northern, western and part of the southern border of the parcel are bordered by small brooks. However, the low-lying nature of them coupled with their locations set perpendicular to the existing urban edge of Kenilworth of or a significant distance to the west of the existing urban edge of Kenilworth means that the brooks play little role in helping to protect the countryside within the Green Belt from encroachment from Kenilworth.

| Land Parcel Ref: | KE6 | Main Authority: | Warwick District Council | |
|------------------|-------------|-----------------|--------------------------|--|
| Parcel Type: | Land Parcel | | | |

Purpose 4 - To preserve the setting and special character of historic towns

Issue 4a - Parcel forms an historical and/or visual setting to the historic town

Is the parcel partially or wholly within or adjacent to a Conservation Area within an historic town? Does the parcel have good intervisibility with the historic core of an historic town? ore: 4

Score:

Notes:

The parcel overlaps with the Kenilworth Conservation Area which sits within the urban area of the historic town of Kenilworth at the northern and eastern border of the parcel. The land within the parcel has excellent visibility with its historic core.

Land Parcel

Purpose 5 - To assist in urban regeneration by encouraging the recycling of derelict and other urban land

Issue 5a - The need to incentivise development on derelict and other urban land within settlements

All parcels make an equally significant contribution (+4) to this purpose.

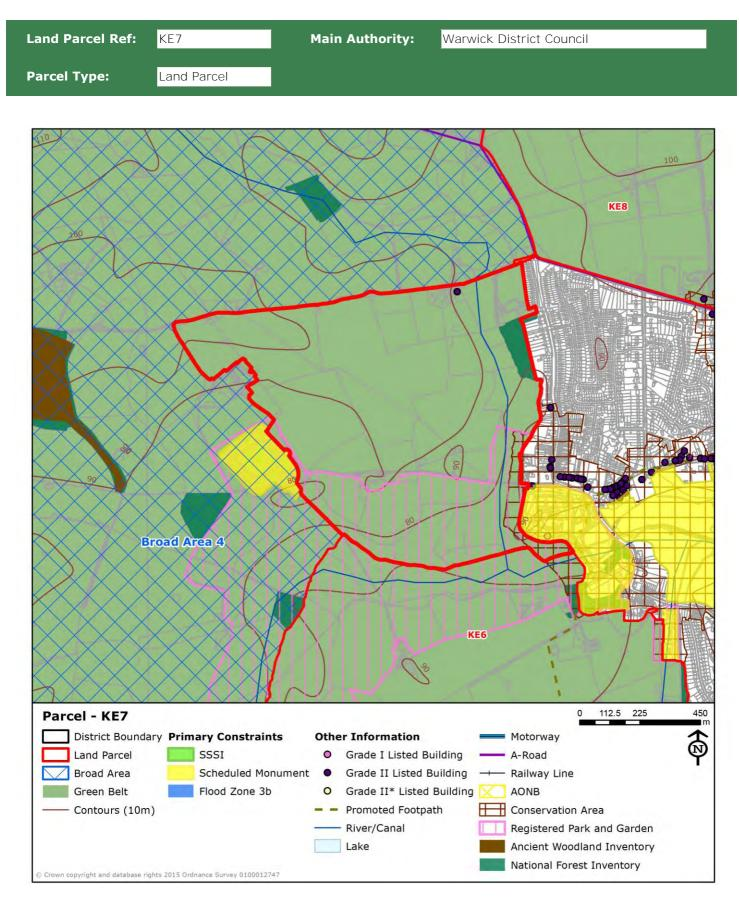
All Green Belt makes a strategic contribution to urban regeneration by restricting the land available for development and encouraging developers to seek out and recycle derelict / urban sites.

The Local Authorities involved in this review are covered by the Coventry and Warwickshire Housing Market Area (HMA). Defining the area as an HMA reflects the key functional linkages that operate between where people live and work and the household demand and preferences that define the area. As the whole Housing Market Area functions as one unit, this makes it difficult to accurately assess whether one individual parcel considered in isolation makes a more significant contribution than another to incentivising development on previously developed land. What can be said is that all parcels make an equally significant contribution to this purpose and are each given a score of 4.

| Land Parcel Ref: | KE6 | Main Authority: | Warwick District Council | |
|------------------|-------------|-----------------|--------------------------|--|
| Parcel Type: | Land Parcel | | | |

Score Summary

| Purpose 1 Score: | 1 /4 |
|------------------|--------|
| Purpose 2 Score: | 0 /4 |
| Purpose 3 Score: | 3 /4 |
| Purpose 4 Score: | 4 /4 |
| Purpose 5 Score: | 4 /4 |
| Total Score: | 12 /20 |



| Main Authority: | Warwick District Council |
|--------------------|--------------------------|
| | |
| Other Authorities: | N/A |

| Land Parcel Ref: | KE7 | Main Authority: | Warwick District Council | |
|------------------|-------------|-----------------|--------------------------|--|
| Parcel Type: | Land Parcel | | | |

Purpose 1 - To check the unrestricted sprawl of large built-up areas

Issue 1a - Ribbon development

Does the parcel play a role in preventing ribbon development and/or has the Green Belt within the parcel already been compromised by ribbon development?

Score:

Notes:

The parcel plays some role in preventing ribbon development along the southern side of Chase Lane at the northern edge of the parcel.

Issue 1b - Openness

Is the parcel free from development? Does the parcel have a sense of openness?

1

| Score: | |
|--------|--|
| | |

Notes:

The parcel contains two farms/stables and their associated farm houses. In addition, a modern primary school has been constructed in the north eastern corner of the parcel. The buildings associated with these developments have compromised the openness of the Green Belt within their immediate vicinity. However, the vast majority of the Green Belt within the parcel is undeveloped and open agricultural fields.

| Land Parcel Ref: | KE7 | Main Authority: | Warwick District Council |
|------------------|-----------------|------------------|--------------------------|
| Parcel Type: | Land Parcel | l | |
| Purpose 2 - To | o prevent neigh | bouring towns me | rging into one another |

Issue 2a - Location of parcel and distance between neighbouring settlements

Is the parcel located within an existing settlement?

If no, what is the width of the gap between the settlements at the point that the parcel is intersected?

Score: 0

Notes:

Measured along the northern border of the parcel, the settlements of Baddesley Clinton and Chadwick End are located roughly 6.8km to the west.

| Land Parcel Ref: | KE7 | Main Authority: | Warwick District Council | |
|------------------|-------------|-----------------|--------------------------|--|
| Parcel Type: | Land Parcel | | | |

Purpose 3 - To assist in the safeguarding of the countryside from encroachment

Issue 3a - Significance of existing urbanising influences

Does the parcel have the characteristics of countryside and/or connect to land with the characteristics of countryside?

Has the parcel already been affected by encroachment of urbanised built development?

| ~ | |
|--------|--|
| Score: | |
| SCULE. | |
| | |

Notes:

The parcel contains two farms/stables and their associated farm houses. In addition, a modern primary school has been constructed in the north eastern corner of the parcel. The farms and associated residential dwellings are common in the countryside and are not considered to be urbanising influences on the rural character of the countryside. The primary school and associated car park, which is relatively modern in appearance, is. However, the school and its grounds are well screened from the surrounding countryside by trees, limiting the urbanising effects of the school on the wider Green Belt. Furthermore, the vast majority of the Green Belt within the parcel is undeveloped and open agricultural fields.

Issue 3b - Significance of boundaries / features to contain development and prevent encroachment

Are there existing natural or man-made features / boundaries that would prevent encroachment in the long term? (These could be outside the parcel)

| Score | |
|-------|--|
|-------|--|

| e: | 2 | |
|----|---|--|
|----|---|--|

1

Notes:

A small brook runs along the southern and eastern (against the urban edge of Kenilworth) border of the parcel. The low-lying nature of the brook coupled with its location set perpendicular to the existing urban edge of Kenilworth and along the existing urban edge of Kenilworth means that the brook plays little role in helping to protect the countryside within the Green Belt from encroachment from Kenilworth.

| Land Parcel Ref: | KE7 | Main Authority: | Warwick District Council | |
|------------------|-------------|-----------------|--------------------------|--|
| Parcel Type: | Land Parcel | | | |

Purpose 4 - To preserve the setting and special character of historic towns

Issue 4a - Parcel forms an historical and/or visual setting to the historic town

Is the parcel partially or wholly within or adjacent to a Conservation Area within an historic town? Does the parcel have good intervisibility with the historic core of an historic town? ore: 4

Score:

Notes:

The parcel overlaps with the Kenilworth Conservation Area which sits within the urban area of the historic town of Kenilworth at the eastern border of the parcel. The land within the parcel has excellent visibility with its historic core.

Land Parcel

Purpose 5 - To assist in urban regeneration by encouraging the recycling of derelict and other urban land

Issue 5a - The need to incentivise development on derelict and other urban land within settlements

All parcels make an equally significant contribution (+4) to this purpose.

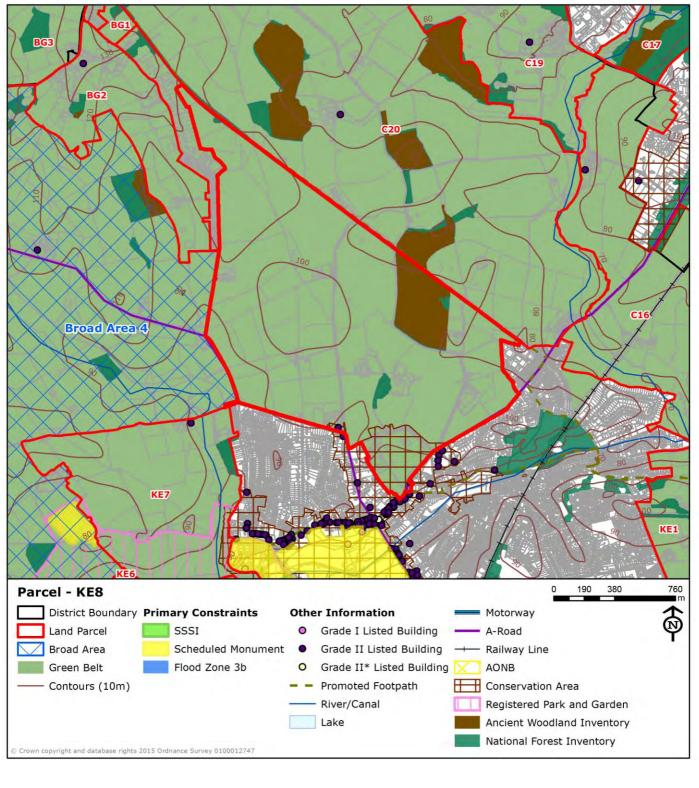
All Green Belt makes a strategic contribution to urban regeneration by restricting the land available for development and encouraging developers to seek out and recycle derelict / urban sites.

The Local Authorities involved in this review are covered by the Coventry and Warwickshire Housing Market Area (HMA). Defining the area as an HMA reflects the key functional linkages that operate between where people live and work and the household demand and preferences that define the area. As the whole Housing Market Area functions as one unit, this makes it difficult to accurately assess whether one individual parcel considered in isolation makes a more significant contribution than another to incentivising development on previously developed land. What can be said is that all parcels make an equally significant contribution to this purpose and are each given a score of 4.

| Land Parcel Ref: | KE7 | Main Authority: | Warwick District Council |
|------------------|-------------|-----------------|--------------------------|
| Parcel Type: | Land Parcel | | |

Score Summary

| Purpose 1 Score: | 2 /4 |
|------------------|--------|
| Purpose 2 Score: | 0 /4 |
| Purpose 3 Score: | 3 /4 |
| Purpose 4 Score: | 4 /4 |
| Purpose 5 Score: | 4 /4 |
| Total Score: | 13 /20 |



| Main Authority: | Warwick District Council |
|--------------------|--------------------------|
| | |
| Other Authorities: | N/A |
| | |

| Land Parcel Ref: | KE8 | Main Authority: | Warwick District Council | |
|------------------|-------------|-----------------|--------------------------|--|
| Parcel Type: | Land Parcel | | | |

Purpose 1 - To check the unrestricted sprawl of large built-up areas

Issue 1a - Ribbon development

Does the parcel play a role in preventing ribbon development and/or has the Green Belt within the parcel already been compromised by ribbon development? 2

Score:

Notes:

The parcel plays a significant role in preventing sprawling ribbon development along multiple roads which extend northwards towards Coventry from Kenilworth. These include Birmingham Road, Hollis Lane and Crackley Lane.

Issue 1b - Openness

Is the parcel free from development? Does the parcel have a sense of openness?

1

Notes:

The parcel contains a handful of farms and large isolated dwellings. A nursery and primary school sit next to the northern edge of Kenilworth at the junction of Beehive Hill and Hollis Lane. A tennis club sits within the parcel to the east of Crackley Lane. The buildings associated with these developments have compromised the openness of the Green Belt within their immediate vicinity; however, the vast majority of the Green Belt within the parcel is undeveloped and open agricultural fields. All but two of the developments within the parcel are concentrated in the southern third of the parcel closest to the northern edge of the parcel. It is this area of the parcel where the openness of the Green Belt has been compromised most.

| Land Parcel Ref: | KE8 | Main Authority: | Warwick District Council | |
|---|-------------|-----------------|--------------------------|--|
| Parcel Type: | Land Parcel | l | | |
| Purpose 2 - To prevent neighbouring towns merging into one another | | | | |
| Issue 2a - Location of parcel and distance between neighbouring settlements | | | | |

Is the parcel located within an existing settlement?

If no, what is the width of the gap between the settlements at the point that the parcel is intersected?

| Scorol | 1 |
|--------|---|
| Score: | 4 |

Notes:

Measured along Birmingham Road at the western edge of the parcel, the village of Burton Green which has merged with the City of Coventry is located roughly 950m to the north of Kenilworth.

| Land Parcel Ref: | KE8 | Main Authority: | Warwick District Council | |
|------------------|-------------|-----------------|--------------------------|--|
| Parcel Type: | Land Parcel | | | |

Purpose 3 - To assist in the safeguarding of the countryside from encroachment

Issue 3a - Significance of existing urbanising influences

Does the parcel have the characteristics of countryside and/or connect to land with the characteristics of countryside?

Has the parcel already been affected by encroachment of urbanised built development?

| Score: | |
|--------|--|
| | |

1

2

Notes:

The parcel contains a handful of farms and large isolated dwellings which are common in the countryside and are consistent with its rural character. Such developments are therefore not considered to be encroaching upon the Green Belt. A relatively modern nursery and primary school sit next to the northern edge of Kenilworth at the junction of Beehive Hill and Hollis Lane and a tennis club sits within the parcel to the east of Crackley Lane. These developments are considered to have an urbanising influence on the countryside within their immediate vicinity and are therefore considered to be northwards encroachment of the countryside from Kenilworth. However, the vast majority of the Green Belt within the parcel is undeveloped and open agricultural fields.

Issue 3b - Significance of boundaries / features to contain development and prevent encroachment

Are there existing natural or man-made features / boundaries that would prevent encroachment in the long term? (These could be outside the parcel)

Notes:

The Kenilworth Greenway (a disused railway line) runs along the southern edge of the parcel. However, this boundary runs perpendicular to the urban edge of Kenilworth at the eastern edge of the parcel and is a significant distance from the urban edge for the majority of the parcel. Therefore, it is not considered to play any role in protecting the countryside to the north of Kenilworth and to the south east of Burton Green from encroachment.

| Land Parcel Ref: | KE8 | Main Authority: | Warwick District Council | |
|------------------|-------------|-----------------|--------------------------|--|
| Parcel Type: | Land Parcel | | | |

Purpose 4 - To preserve the setting and special character of historic towns

Issue 4a - Parcel forms an historical and/or visual setting to the historic town

Is the parcel partially or wholly within or adjacent to a Conservation Area within an historic town? Does the parcel have good intervisibility with the historic core of an historic town? ore: 4

Score:

Notes:

The parcel overlaps with the Kenilworth Conservation Area which sits within the urban area of the historic town of Kenilworth at the southern border of the parcel. Certain areas in the parcel have intervisibility with its historic core.

Land Parcel

Purpose 5 - To assist in urban regeneration by encouraging the recycling of derelict and other urban land

Issue 5a - The need to incentivise development on derelict and other urban land within settlements

All parcels make an equally significant contribution (+4) to this purpose.

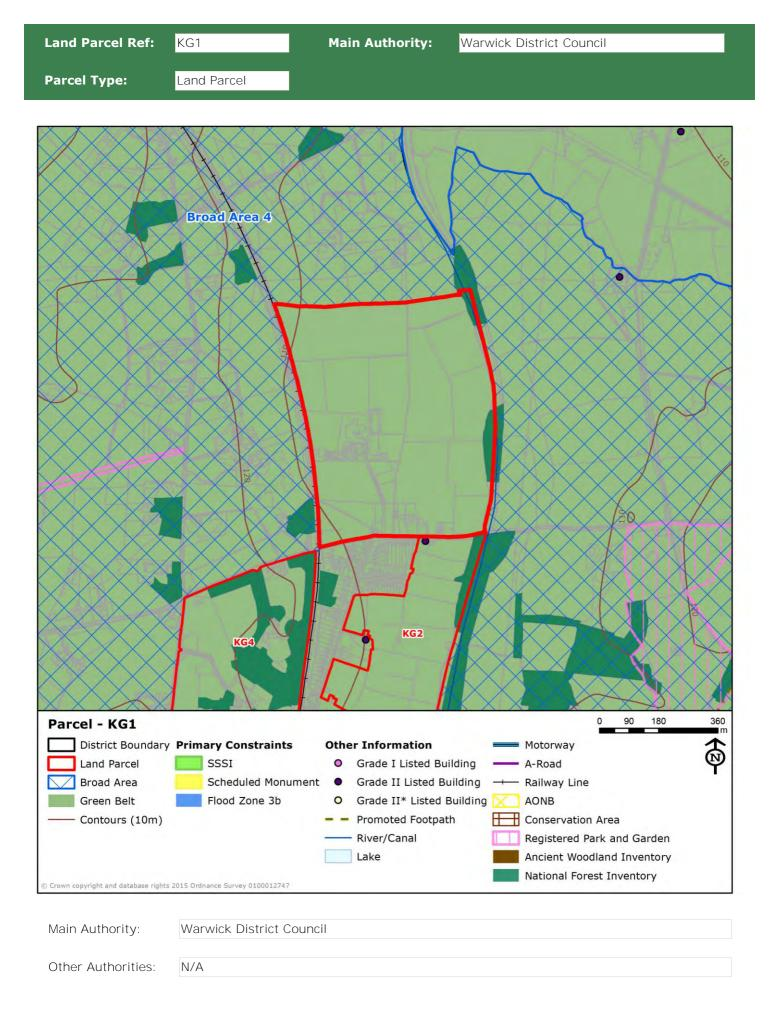
All Green Belt makes a strategic contribution to urban regeneration by restricting the land available for development and encouraging developers to seek out and recycle derelict / urban sites.

The Local Authorities involved in this review are covered by the Coventry and Warwickshire Housing Market Area (HMA). Defining the area as an HMA reflects the key functional linkages that operate between where people live and work and the household demand and preferences that define the area. As the whole Housing Market Area functions as one unit, this makes it difficult to accurately assess whether one individual parcel considered in isolation makes a more significant contribution than another to incentivising development on previously developed land. What can be said is that all parcels make an equally significant contribution to this purpose and are each given a score of 4.

| Land Parcel Ref: | KE8 | Main Authority: | Warwick District Council |
|------------------|-------------|-----------------|--------------------------|
| Parcel Type: | Land Parcel | | |

Score Summary

| Purpose 1 Score: | 3 /4 |
|------------------|--------|
| Purpose 2 Score: | 4 /4 |
| Purpose 3 Score: | 3 /4 |
| Purpose 4 Score: | 4 /4 |
| Purpose 5 Score: | 4 /4 |
| Total Score: | 18 /20 |



| Land Parcel Ref: | KG1 | Main Authority: | Warwick District Council | |
|------------------|-------------|-----------------|--------------------------|--|
| Parcel Type: | Land Parcel | | | |

Purpose 1 - To check the unrestricted sprawl of large built-up areas

Issue 1a - Ribbon development

Does the parcel play a role in preventing ribbon development and/or has the Green Belt within the parcel already been compromised by ribbon development? 0

Score:

Notes:

The parcel represents a relatively thin corridor of Green Belt land in between a railway line at its western edge and the Grand Union Canal at its eastern edge. There is no potential for sprawling ribbon development along either of these route ways.

Issue 1b - Openness

Is the parcel free from development? Does the parcel have a sense of openness?

1

| Score: | |
|--------|--|
| | |

Notes:

The parcel contains a handful of residential dwellings on the northern side of Rising Lane and a farm/stables. The buildings associated with these developments compromise the openness of the Green Belt within their immediate vicinity; however, the majority of the parcel is free from development and open.

| Land Parcel Ref: | KG1 | Main Authority: | Warwick District Council |
|--|-------------|-----------------|--------------------------|
| Parcel Type: | Land Parcel | | |
| Purpose 2 - To prevent neighbouring towns merging into one another | | | |

Issue 2a - Location of parcel and distance between neighbouring settlements

Is the parcel located within an existing settlement?

If no, what is the width of the gap between the settlements at the point that the parcel is intersected?

| Score: | 2 |
|--------|---|
|--------|---|

Notes:

Measured roughly along the railway line along the western edge of the parcel, the closest settlement to the village of Kingswood is the village of Chessetts Wood roughly 1.1km to the north.

| Land Parcel Ref: | KG1 | Main Authority: | Warwick District Council | |
|------------------|-------------|-----------------|--------------------------|--|
| Parcel Type: | Land Parcel | | | |

Purpose 3 - To assist in the safeguarding of the countryside from encroachment

Issue 3a - Significance of existing urbanising influences

Does the parcel have the characteristics of countryside and/or connect to land with the characteristics of countryside?

Has the parcel already been affected by encroachment of urbanised built development?

| ~ | |
|--------|--|
| Score: | |
| | |

2

Notes:

The majority of the parcel is made up of undeveloped and open agricultural fields. The parcel contains a handful of residential dwellings on the northern side of Rising Lane and a farm/stables. These developments are common within the countryside and are not considered to be urbanising influences, i.e. encroachment on the countryside. Therefore, it is the Green Belt designation within the parcel, which is the primary defence against the northward encroachment of Kingswood.

Issue 3b - Significance of boundaries / features to contain development and prevent encroachment

Are there existing natural or man-made features / boundaries that would prevent encroachment in the long term? (These could be outside the parcel)

| Score: | 1 | |
|--------|---|--|
|--------|---|--|

Notes:

The parcel represents a relatively thin corridor of Green Belt land in between a railway line at its western edge and the Grand Union Canal at its eastern edge. Both borders represent significant boundaries helping to prevent encroachment of the countryside to the west and east; however, there is nothing preventing encroachment to the north of the Kingswood. Therefore, the boundaries, which lie perpendicular to the urban edge of this side of the village, are less significant.

| Land Parcel Ref: | KG1 | Main Authority: | Warwick District Council |
|------------------|-------------|-----------------|--------------------------|
| Parcel Type: | Land Parcel | | |

Purpose 4 - To preserve the setting and special character of historic towns

Issue 4a - Parcel forms an historical and/or visual setting to the historic town

Is the parcel partially or wholly within or adjacent to a Conservation Area within an historic town? Does the parcel have good intervisibility with the historic core of an historic town? ore: 0

Score:

Notes:

The parcel does not overlap with a Conservation Area within an historic town. In addition, there is no intervisibility between the historic core of a historic town and the parcel.

Land Parcel

Purpose 5 - To assist in urban regeneration by encouraging the recycling of derelict and other urban land

Issue 5a - The need to incentivise development on derelict and other urban land within settlements

All parcels make an equally significant contribution (+4) to this purpose.

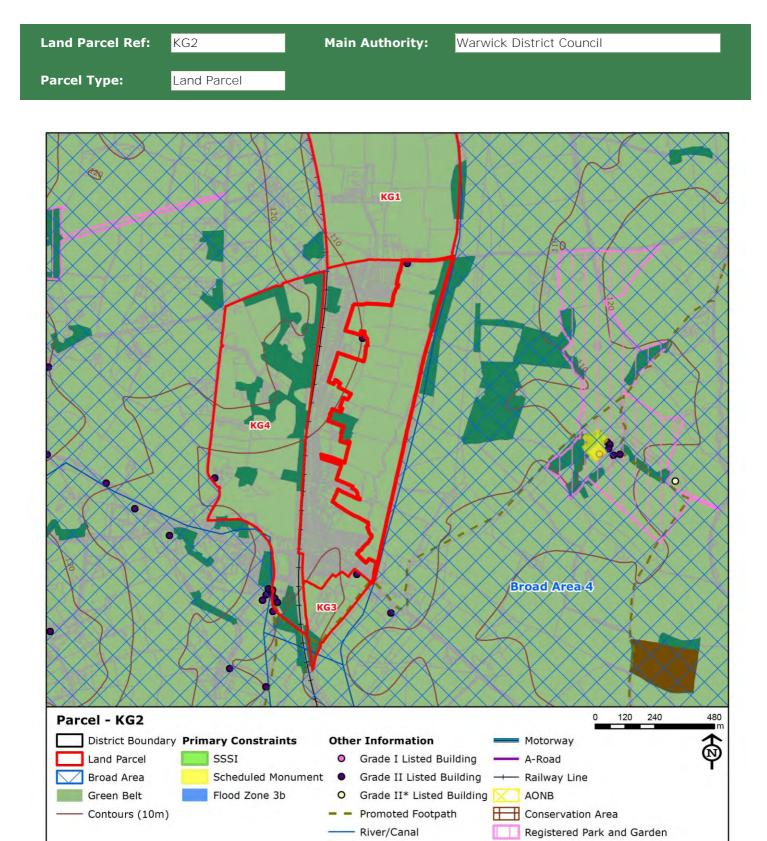
All Green Belt makes a strategic contribution to urban regeneration by restricting the land available for development and encouraging developers to seek out and recycle derelict / urban sites.

The Local Authorities involved in this review are covered by the Coventry and Warwickshire Housing Market Area (HMA). Defining the area as an HMA reflects the key functional linkages that operate between where people live and work and the household demand and preferences that define the area. As the whole Housing Market Area functions as one unit, this makes it difficult to accurately assess whether one individual parcel considered in isolation makes a more significant contribution than another to incentivising development on previously developed land. What can be said is that all parcels make an equally significant contribution to this purpose and are each given a score of 4.

| Land Parcel Ref: | KG1 | Main Authority: | Warwick District Council |
|------------------|-------------|-----------------|--------------------------|
| Parcel Type: | Land Parcel | | |

Score Summary

| Purpose 1 Score: | 1 /4 |
|------------------|--------|
| Purpose 2 Score: | 2 /4 |
| Purpose 3 Score: | 3 /4 |
| Purpose 4 Score: | 0 /4 |
| Purpose 5 Score: | 4 /4 |
| Total Score: | 10 /20 |



| | Lake | Ancient Woodland Inventory National Forest Inventory |
|-----------------------------------|--------------------------------------|--|
| © Crown copyright and database ri | ghts 2015 Ordnance Survey 0100012747 | |
| | | |
| Main Authority: | Warwick District Council | |
| Other Authorities: | N/A | |

| Land Parcel Ref: | KG2 | Main Authority: | Warwick District Council | |
|------------------|-------------|-----------------|--------------------------|--|
| Parcel Type: | Land Parcel | | | |

Purpose 1 - To check the unrestricted sprawl of large built-up areas

Issue 1a - Ribbon development

Does the parcel play a role in preventing ribbon development and/or has the Green Belt within the parcel already been compromised by ribbon development?

Score:

Notes:

The parcel plays no role in preventing sprawling ribbon development to the east of Kingswood. This is largely due to the close proximity of the Grand Union Canal to the existing urban edge of the village.

Issue 1b - Openness

Is the parcel free from development? Does the parcel have a sense of openness?

2

Notes:

The parcel contains one large residential building directly adjacent to the village along the southern side of Rising Lane. Given the location of this single development, it is considered to have a limited effect on the openness of the Green Belt within or immediately adjacent to the parcel.

| Land Parcel Ref: | KG2 | Main Authority: | Warwick District Council | |
|--|-------------|-----------------|--------------------------|--|
| Parcel Type: | Land Parcel | | | |
| Purpose 2 - To prevent neighbouring towns merging into one another | | | | |

Issue 2a - Location of parcel and distance between neighbouring settlements

Is the parcel located within an existing settlement?

If no, what is the width of the gap between the settlements at the point that the parcel is intersected?

| Score: 2 |
|----------|
|----------|

Notes:

Measured along Rising Lane at the northern edge of the parcel, Kingswood lies roughly 1.4km to the west of the settlements of Baddesley Clinton and Chadwick End.

| Land Parcel Ref: | KG2 | Main Authority: | Warwick District Council | |
|------------------|-------------|-----------------|--------------------------|--|
| Parcel Type: | Land Parcel | | | |

Purpose 3 - To assist in the safeguarding of the countryside from encroachment

Issue 3a - Significance of existing urbanising influences

Does the parcel have the characteristics of countryside and/or connect to land with the characteristics of countryside?

Has the parcel already been affected by encroachment of urbanised built development?

| C | |
|----------|--|
| Score: | |
| SCULC. | |

2

0

Notes:

The parcel contains one large residential building directly adjacent to the village along the southern side of Rising Lane. Given the location of this single development, it is considered to have a limited effect on the openness of the Green Belt within or immediately adjacent to the parcel. It is not considered an urbanising influence on the countryside that surrounds the village and is therefore not considered to be encroachment on the countryside.

Issue 3b - Significance of boundaries / features to contain development and prevent encroachment

Are there existing natural or man-made features / boundaries that would prevent encroachment in the long term? (These could be outside the parcel)

Notes:

The Grand Union Canal represents the eastern border of the parcel. The canal sits close to the existing urban edge of the village and therefore represents a significant boundary preventing encroachment of the wider countryside to the east of the parcel.

| Land Parcel Ref: | KG2 | Main Authority: | Warwick District Council | |
|------------------|-------------|-----------------|--------------------------|--|
| Parcel Type: | Land Parcel | | | |

Purpose 4 - To preserve the setting and special character of historic towns

Issue 4a - Parcel forms an historical and/or visual setting to the historic town

Is the parcel partially or wholly within or adjacent to a Conservation Area within an historic town? Does the parcel have good intervisibility with the historic core of an historic town? ore: 0

Score:

Notes:

The parcel does not overlap with a Conservation Area within an historic town. In addition, there is no intervisibility between the historic core of a historic town and the parcel.

Land Parcel

Purpose 5 - To assist in urban regeneration by encouraging the recycling of derelict and other urban land

Issue 5a - The need to incentivise development on derelict and other urban land within settlements

All parcels make an equally significant contribution (+4) to this purpose.

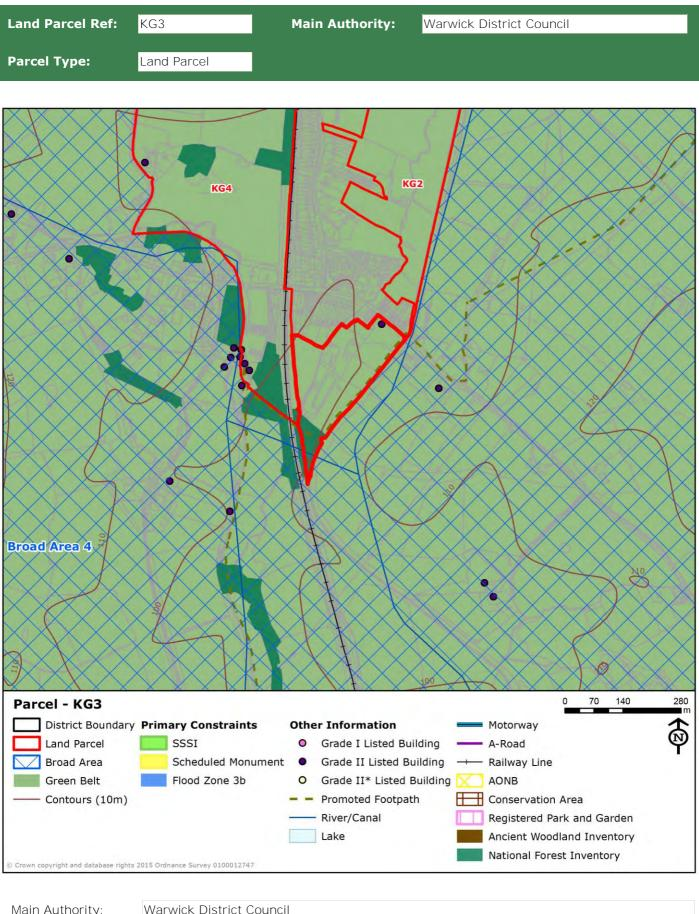
All Green Belt makes a strategic contribution to urban regeneration by restricting the land available for development and encouraging developers to seek out and recycle derelict / urban sites.

The Local Authorities involved in this review are covered by the Coventry and Warwickshire Housing Market Area (HMA). Defining the area as an HMA reflects the key functional linkages that operate between where people live and work and the household demand and preferences that define the area. As the whole Housing Market Area functions as one unit, this makes it difficult to accurately assess whether one individual parcel considered in isolation makes a more significant contribution than another to incentivising development on previously developed land. What can be said is that all parcels make an equally significant contribution to this purpose and are each given a score of 4.

| Land Parcel Ref: | KG2 | Main Authority: | Warwick District Council |
|------------------|-------------|-----------------|--------------------------|
| Parcel Type: | Land Parcel | | |

Score Summary

| Purpose 1 Score: | 2 /4 |
|------------------|--------|
| Purpose 2 Score: | 2 /4 |
| Purpose 3 Score: | 2 /4 |
| Purpose 4 Score: | 0 /4 |
| Purpose 5 Score: | 4 /4 |
| Total Score: | 10 /20 |



| Main Authority: | Warwick District Council |
|--------------------|--------------------------|
| | |
| Other Authorities: | N/A |
| | |

| Land Parcel Ref: | KG3 | Main Authority: | Warwick District Council | |
|------------------|-------------|-----------------|--------------------------|--|
| Parcel Type: | Land Parcel | | | |

Purpose 1 - To check the unrestricted sprawl of large built-up areas

Issue 1a - Ribbon development

Does the parcel play a role in preventing ribbon development and/or has the Green Belt within the parcel already been compromised by ribbon development? 0

Score:

Notes:

The parcel represents a relatively thin corridor of Green Belt land in between a railway line at its western edge and the Grand Union Canal at its eastern edge. The two significant boundaries meet at the southern point of the parcel. Therefore, there is no potential for sprawling ribbon development to the south of Kingswood.

Issue 1b - Openness

Is the parcel free from development? Does the parcel have a sense of openness?

1

Notes:

The parcel is largely free from development with the exception of two isolated residential dwellings. The openness of the Green Belt within the immediate vicinity of these buildings has been compromised and one side of the parcel is bordered by a raised railway line. However, portions of the parcel are not developed and are open to the wider countryside.

| Land Parcel Ref: | KG3 | Main Authority: | Warwick District Council | |
|------------------|-------------|-----------------|--------------------------|--|
| Parcel Type: | Land Parcel | | | |
| | | | | |

Purpose 2 - To prevent neighbouring towns merging into one another

Issue 2a - Location of parcel and distance between neighbouring settlements

Is the parcel located within an existing settlement?

If no, what is the width of the gap between the settlements at the point that the parcel is intersected?

| Score: | 2 |
|--------|---|
|--------|---|

Notes:

Measured along the Grand Union Canal, the villages of Turner's Green and Rowington are located roughly 1.3km to the south east of the village.

| Land Parcel Ref: | KG3 | Main Authority: | Warwick District Council | |
|------------------|-------------|-----------------|--------------------------|--|
| Parcel Type: | Land Parcel | | | |

Purpose 3 - To assist in the safeguarding of the countryside from encroachment

Issue 3a - Significance of existing urbanising influences

Does the parcel have the characteristics of countryside and/or connect to land with the characteristics of countryside?

| Has the parcel | already been | affected by | encroachment | of urbanised | built development? |
|----------------|--------------|-------------|--------------|--------------|--------------------|

2

Notes:

The parcel is largely free from development with the exception of two isolated residential dwellings. Neither of these developments are considered to be encroaching upon the countryside within the parcel as both developments are common place and consistent with the rural character of the wider countryside.

Issue 3b - Significance of boundaries / features to contain development and prevent encroachment

Are there existing natural or man-made features / boundaries that would prevent encroachment in the long term? (These could be outside the parcel)

| Score: | 0 | |
|--------|---|--|
|--------|---|--|

Notes:

The parcel represents a relatively thin corridor of Green Belt land in between a railway line at its western edge and the Grand Union Canal at its eastern edge. The two significant boundaries meet at the southern point of the parcel helping to prevent encroachment of the wider countryside to the south of Kingswood.

| Land Parcel Ref: | KG3 | Main Authority: | Warwick District Council | |
|------------------|-------------|-----------------|--------------------------|--|
| Parcel Type: | Land Parcel | | | |

Purpose 4 - To preserve the setting and special character of historic towns

Issue 4a - Parcel forms an historical and/or visual setting to the historic town

Is the parcel partially or wholly within or adjacent to a Conservation Area within an historic town? Does the parcel have good intervisibility with the historic core of an historic town? ore: 0

Score:

Notes:

The parcel does not overlap with a Conservation Area within an historic town. In addition, there is no intervisibility between the historic core of a historic town and the parcel.

Land Parcel

Purpose 5 - To assist in urban regeneration by encouraging the recycling of derelict and other urban land

Issue 5a - The need to incentivise development on derelict and other urban land within settlements

All parcels make an equally significant contribution (+4) to this purpose.

All Green Belt makes a strategic contribution to urban regeneration by restricting the land available for development and encouraging developers to seek out and recycle derelict / urban sites.

The Local Authorities involved in this review are covered by the Coventry and Warwickshire Housing Market Area (HMA). Defining the area as an HMA reflects the key functional linkages that operate between where people live and work and the household demand and preferences that define the area. As the whole Housing Market Area functions as one unit, this makes it difficult to accurately assess whether one individual parcel considered in isolation makes a more significant contribution than another to incentivising development on previously developed land. What can be said is that all parcels make an equally significant contribution to this purpose and are each given a score of 4.

| Land Parcel Ref: | KG3 | Main Authority: | Warwick District Council |
|------------------|-------------|-----------------|--------------------------|
| Parcel Type: | Land Parcel | | |

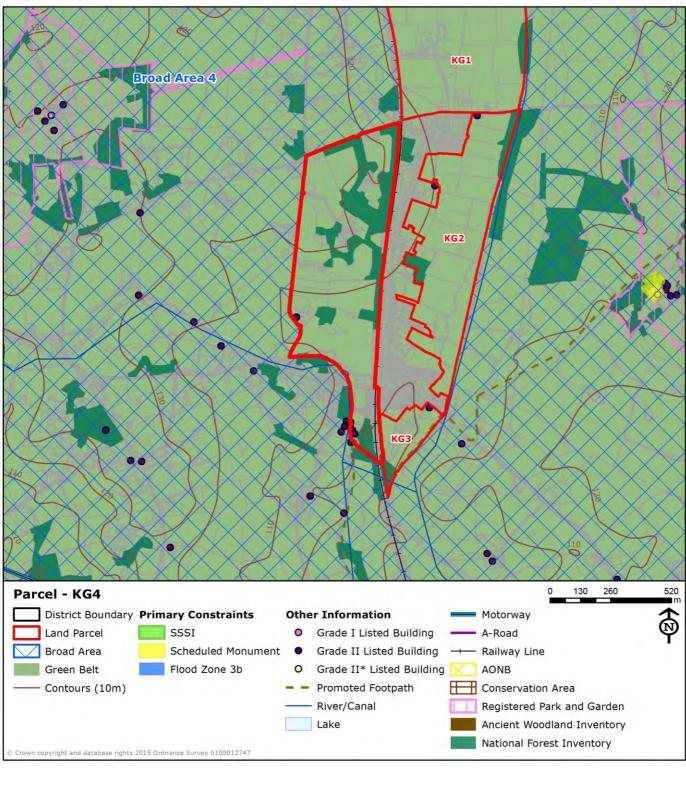
Score Summary

| Purpose 1 Score: | 1 /4 |
|------------------|-------|
| Purpose 2 Score: | 2 /4 |
| Purpose 3 Score: | 2 /4 |
| Purpose 4 Score: | 0 /4 |
| Purpose 5 Score: | 4 /4 |
| Total Score: | 9 /20 |



Parcel Type:

Land Parcel



| Main Authority: | Warwick District Council |
|--------------------|--------------------------|
| | |
| Other Authorities: | N/A |
| | |

| Land Parcel Ref: | KG4 | Main Authority: | Warwick District Council | |
|------------------|-------------|-----------------|--------------------------|--|
| Parcel Type: | Land Parcel | | | |

Purpose 1 - To check the unrestricted sprawl of large built-up areas

Issue 1a - Ribbon development

Does the parcel play a role in preventing ribbon development and/or has the Green Belt within the parcel already been compromised by ribbon development?

Score:

Notes:

The parcel plays some role in helping to prevent sprawling ribbon development northwards along the eastern side of Mill Lane from the development around its junction with Old Warwick Road.

Issue 1b - Openness

Is the parcel free from development? Does the parcel have a sense of openness?

1

Notes:

The parcel contains several large isolated residential dwellings. The openness of the Green Belt within the immediate vicinity of the buildings associated with these dwellings has been compromised. However, the grounds of these dwellings are largely undeveloped and open to the wider countryside.

| Land Parcel Ref: | KG4 | Main Authority: | Warwick District Council | |
|------------------|-------------|-----------------|--------------------------|--|
| Parcel Type: | Land Parcel | | | |
| | | | | |

Purpose 2 - To prevent neighbouring towns merging into one another

Issue 2a - Location of parcel and distance between neighbouring settlements

Is the parcel located within an existing settlement?

If no, what is the width of the gap between the settlements at the point that the parcel is intersected?

| Score: | 2 |
|--------|---|
| | |

Notes:

Measured roughly along Old Warwick Road, the distance between Kingswood and the village of Lapworth to the west is roughly 2.3km.

| Land Parcel Ref: | KG4 | Main Authority: | Warwick District Council | |
|------------------|-------------|-----------------|--------------------------|--|
| Parcel Type: | Land Parcel | | | |

Purpose 3 - To assist in the safeguarding of the countryside from encroachment

Issue 3a - Significance of existing urbanising influences

Does the parcel have the characteristics of countryside and/or connect to land with the characteristics of countryside?

Has the parcel already been affected by encroachment of urbanised built development?

| Score: | |
|--------|--|
| | |

2

Notes:

The parcel contains several large isolated residential dwellings. The openness of the Green Belt within the immediate vicinity of the buildings associated with these dwellings has been compromised. However, such large detached dwellings are common in the surrounding countryside and consistent with its rural character. Therefore, the dwellings are not considered encroachment on the countryside.

Issue 3b - Significance of boundaries / features to contain development and prevent encroachment

Are there existing natural or man-made features / boundaries that would prevent encroachment in the long term? (These could be outside the parcel)

| Score: | 2 | |
|--------|---|--|
| | | |

Notes:

The eastern border of the parcel adjacent to the village of Kingswood is bordered by a railway line. The railway line represents a permanent defensible boundary inhibiting the encroachment of the countryside within the parcel and to the west. Urbanising development within the parcel would represent a significant breach of this defensible boundary and would constitute encroachment of the corridor of countryside within the parcel. The parcel has the Stratford upon Avon Canal running along is southern border. Similar to the railway, the canal helps to prevent encroachment of the countryside within the parcel from the village to the south. However, should further development occur within the parcel, there are no significant boundaries helping to protect all the countryside within the parcel, or to the west, from encroachment. Therefore, it is considered that there are no significant boundaries helping to protect the Green Belt designation the principle protector of the countryside.

| Land Parcel Ref: | KG4 | Main Authority: | Warwick District Council | |
|------------------|-------------|-----------------|--------------------------|--|
| Parcel Type: | Land Parcel | | | |

Purpose 4 - To preserve the setting and special character of historic towns

Issue 4a - Parcel forms an historical and/or visual setting to the historic town

Is the parcel partially or wholly within or adjacent to a Conservation Area within an historic town? Does the parcel have good intervisibility with the historic core of an historic town? ore: 0

Score:

Notes:

The parcel does not overlap with a Conservation Area within an historic town. In addition, there is no intervisibility between the historic core of a historic town and the parcel.

Land Parcel

Purpose 5 - To assist in urban regeneration by encouraging the recycling of derelict and other urban land

Issue 5a - The need to incentivise development on derelict and other urban land within settlements

All parcels make an equally significant contribution (+4) to this purpose.

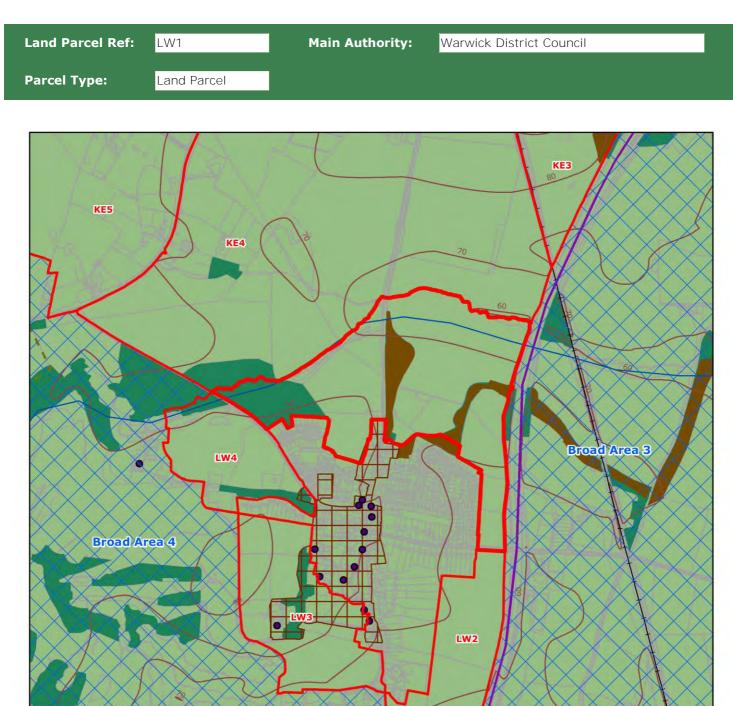
All Green Belt makes a strategic contribution to urban regeneration by restricting the land available for development and encouraging developers to seek out and recycle derelict / urban sites.

The Local Authorities involved in this review are covered by the Coventry and Warwickshire Housing Market Area (HMA). Defining the area as an HMA reflects the key functional linkages that operate between where people live and work and the household demand and preferences that define the area. As the whole Housing Market Area functions as one unit, this makes it difficult to accurately assess whether one individual parcel considered in isolation makes a more significant contribution than another to incentivising development on previously developed land. What can be said is that all parcels make an equally significant contribution to this purpose and are each given a score of 4.

| Land Parcel Ref: | KG4 | Main Authority: | Warwick District Council |
|------------------|-------------|-----------------|--------------------------|
| Parcel Type: | Land Parcel | | |

Score Summary

| Purpose 1 Score: | 2 /4 |
|------------------|--------|
| Purpose 2 Score: | 2 /4 |
| Purpose 3 Score: | 4 /4 |
| Purpose 4 Score: | 0 /4 |
| Purpose 5 Score: | 4 /4 |
| Total Score: | 12 /20 |



| Parcel - LW1 | | | 0 95 190 | 380 |
|-------------------------------------|---------------------------------|---------------------------------------|----------------------------|-----|
| District Boundary | Primary Constraints | Other Information | | 4 |
| Land Parcel | SSSI | • Grade I Listed Building | A-Road | |
| Broad Area | Scheduled Monument | • Grade II Listed Building | Railway Line | |
| Green Belt | Flood Zone 3b | O Grade II* Listed Building | AONB | |
| Contours (10m) | | Promoted Footpath | Conservation Area | |
| | | River/Canal | Registered Park and Garden | |
| | | Lake | Ancient Woodland Inventory | |
| | | | National Forest Inventory | |
| Crown copyright and database rights | 2015 Ordnance Survey 0100012747 | | | |

| Main Authority: | Warwick District Council |
|--------------------|--------------------------|
| Other Authorities: | N/A |
| | |

| Land Parcel Ref: | LW1 | Main Authority: | Warwick District Council |
|------------------------|-----------------|----------------------|---|
| Parcel Type: | Land Parcel | l | |
| | | | |
| Durnose 1 - Te | o chock the uni | restricted sprawl of | large huilt-un areas |
| | | restricted sprawl of | large built-up areas |
| - Issue 1a - Ribboi | n development | <u>-</u> | and/or has the Green Belt within the parcel |

Notes:

The parcel plays a role in preventing ribbon development to the north along Warwick Road.

Issue 1b - Openness

Is the parcel free from development? Does the parcel have a sense of openness?

2

Notes:

The parcel contains no permanent development. Therefore the Green Belt within the parcel is open.

| Land Parcel Ref: | LW1 | Main Authority: | Warwick District Council | |
|------------------|-------------|-----------------|--------------------------|--|
| Parcel Type: | Land Parcel | | | |
| | | | | |

Purpose 2 - To prevent neighbouring towns merging into one another

Issue 2a - Location of parcel and distance between neighbouring settlements

Is the parcel located within an existing settlement?

If no, what is the width of the gap between the settlements at the point that the parcel is intersected?

| Score: | 2 |
|--------|-----|
| score: | ۷ ک |

Notes:

Measured from the edge of Leek Wooton along Warwick Road, Kenilworth lies 1.1km to the north of Leek Wooton.

| Land Parcel Ref: | LW1 | Main Authority: | Warwick District Council | |
|------------------|-------------|-----------------|--------------------------|--|
| Parcel Type: | Land Parcel | | | |

Purpose 3 - To assist in the safeguarding of the countryside from encroachment

Issue 3a - Significance of existing urbanising influences

2

Does the parcel have the characteristics of countryside and/or connect to land with the characteristics of countryside?

| Has the parcel | already been | affected by en | croachment of | urbanised bui | It development? |
|----------------|--------------|----------------|---------------|---------------|-----------------|
| | | | | | |

| Fearal | |
|--------|--|
| Score: | |

Notes:

The parcel contains no permanent development. The western half of the northern border of the parcel contains an area of hardstanding used for the storage of caravans for sale. This has a minor urbanising influence on a thin strip of land within the parcel, but it is not considered to detract significantly from the character of the countryside within the parcel or of the wider Green Belt.

Issue 3b - Significance of boundaries / features to contain development and prevent encroachment

Are there existing natural or man-made features / boundaries that would prevent encroachment in the long term? (These could be outside the parcel)

| Score: | 1 |
|--------|---|
|--------|---|

Notes:

The A46 forms the eastern boundary of the parcel and prevents encroachment of the countryside to the east of the parcel. A small stream follows the northern border of the parcel; however, this is considered to be a less significant boundary. There are no significant boundaries to the west which prevent westwards encroachment.

| Land Parcel Ref: | LW1 | Main Authority: | Warwick District Council | |
|------------------|-------------|-----------------|--------------------------|--|
| Parcel Type: | Land Parcel | l | | |

Purpose 4 - To preserve the setting and special character of historic towns

Issue 4a - Parcel forms an historical and/or visual setting to the historic town

Is the parcel partially or wholly within or adjacent to a Conservation Area within an historic town? Does the parcel have good intervisibility with the historic core of an historic town? ore: 0

Score:

Notes:

The parcel does not overlap with a Conservation Area within an historic town. In addition, there is no intervisibility between the historic core of a historic town and the parcel.

Land Parcel

Purpose 5 - To assist in urban regeneration by encouraging the recycling of derelict and other urban land

Issue 5a - The need to incentivise development on derelict and other urban land within settlements

All parcels make an equally significant contribution (+4) to this purpose.

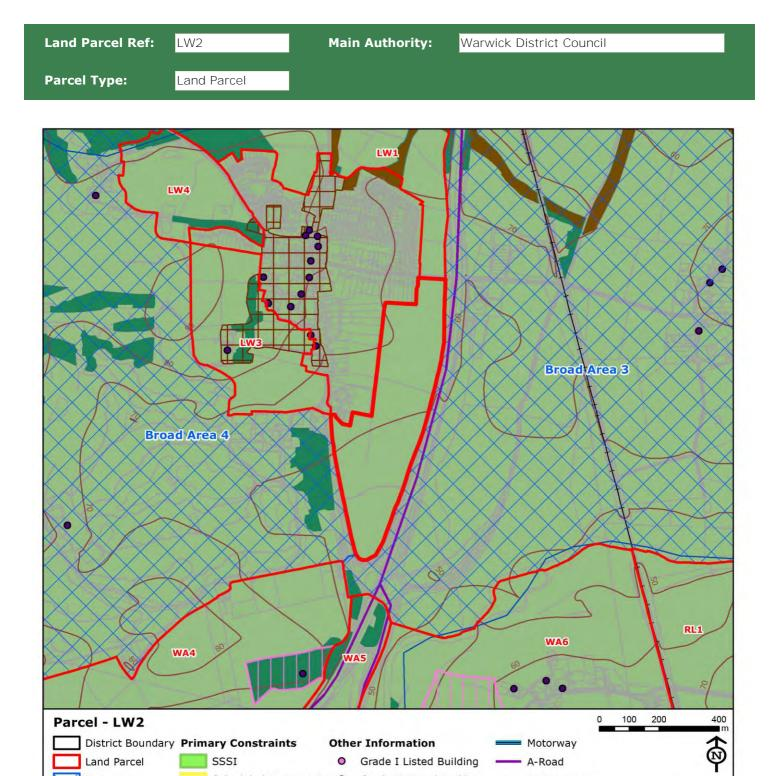
All Green Belt makes a strategic contribution to urban regeneration by restricting the land available for development and encouraging developers to seek out and recycle derelict / urban sites.

The Local Authorities involved in this review are covered by the Coventry and Warwickshire Housing Market Area (HMA). Defining the area as an HMA reflects the key functional linkages that operate between where people live and work and the household demand and preferences that define the area. As the whole Housing Market Area functions as one unit, this makes it difficult to accurately assess whether one individual parcel considered in isolation makes a more significant contribution than another to incentivising development on previously developed land. What can be said is that all parcels make an equally significant contribution to this purpose and are each given a score of 4.

| Land Parcel Ref: | LW1 | Main Authority: | Warwick District Council |
|------------------|-------------|-----------------|--------------------------|
| Parcel Type: | Land Parcel | | |

Score Summary

| Purpose 1 Score: | 4 /4 |
|------------------|--------|
| Purpose 2 Score: | 2 /4 |
| Purpose 3 Score: | 3 /4 |
| Purpose 4 Score: | 0 /4 |
| Purpose 5 Score: | 4 /4 |
| Total Score: | 13 /20 |



| Main Authority: | Warwick District Council |
|--------------------|--------------------------|
| Other Authorities: | N/A |
| Other Authorities. | |

• Grade I Listed Building

Promoted Footpath

River/Canal

Lake

Grade II Listed Building

Grade II* Listed Building

- A-Road

---- Railway Line

AONB

Conservation Area

Registered Park and Garden

Ancient Woodland Inventory National Forest Inventory

SSSI

Flood Zone 3b

Scheduled Monument

0

Land Parcel

Broad Area

Green Belt

- Contours (10m)

Crown copyright and database rights 2015 Ordnance Survey 0100012747

| Land Parcel Ref: | LW2 | Main Authority: | Warwick District Council |
|------------------|-----------------|----------------------|--------------------------|
| Parcel Type: | Land Parcel | l | |
| | | | |
| Purpose 1 - To | o check the uni | restricted sprawl of | large built-up areas |
| Purpose 1 - To | | restricted sprawl of | large built-up areas |

Does the parcel play a role in preventing ribbon development and/or has the Green Belt within the parcel already been compromised by ribbon development? 1

Score:

Notes:

The parcel plays some role in preventing ribbon development along the eastern side of Warwick Road.

Issue 1b - Openness

Is the parcel free from development? Does the parcel have a sense of openness?

2

Notes:

The parcel is made-up of four large agricultural fields; it contains no development.

| Land Parcel Ref: | LW2 | Main Authority: | Warwick District Council | |
|------------------|-------------|-----------------|--------------------------|--|
| Parcel Type: | Land Parcel | | | |
| | | | | |

Purpose 2 - To prevent neighbouring towns merging into one another

Issue 2a - Location of parcel and distance between neighbouring settlements

Is the parcel located within an existing settlement?

If no, what is the width of the gap between the settlements at the point that the parcel is intersected?

| Score: 2 |
|-----------------|
|-----------------|

Notes:

Measured along Coventry Road which connects with the A46 and becomes the eastern edge of the parcel, Warwick lies roughly 1.8km to the south of Leek Wooton.

| Land Parcel Ref: | LW2 | Main Authority: | Warwick District Council | |
|------------------|-------------|-----------------|--------------------------|--|
| Parcel Type: | Land Parcel | | | |

Purpose 3 - To assist in the safeguarding of the countryside from encroachment

Issue 3a - Significance of existing urbanising influences

Does the parcel have the characteristics of countryside and/or connect to land with the characteristics of countryside?

Has the parcel already been affected by encroachment of urbanised built development?

2

Notes:

The parcel is made-up of four large agricultural fields. With no development within the parcel that could be considered an urbanising influence, it is considered that the land within the parcel has the character of countryside.

Issue 3b - Significance of boundaries / features to contain development and prevent encroachment

Are there existing natural or man-made features / boundaries that would prevent encroachment in the long term? (These could be outside the parcel)

| Score: | 0 |
|--------|---|
|--------|---|

Notes:

The A46 lies close to the eastern edge of the parcel and prevents significant encroachment of the countryside to the east, north and south.

| Land Parcel Ref: | LW2 | Main Authority: | Warwick District Council | |
|------------------|-------------|-----------------|--------------------------|--|
| Parcel Type: | Land Parcel | | | |

Purpose 4 - To preserve the setting and special character of historic towns

Issue 4a - Parcel forms an historical and/or visual setting to the historic town

Is the parcel partially or wholly within or adjacent to a Conservation Area within an historic town? Does the parcel have good intervisibility with the historic core of an historic town? ore: 2

Score:

Notes:

The parcel does not overlap with a Conservation Area within an historic town. There is good intervisibility with the historic core of Learnington Spa which lies to the south east. It is considered that this long range but clear intervisibility is a factor in the contribution of the parcel to the setting of Learnington Spa.

Land Parcel

Purpose 5 - To assist in urban regeneration by encouraging the recycling of derelict and other urban land

Issue 5a - The need to incentivise development on derelict and other urban land within settlements

All parcels make an equally significant contribution (+4) to this purpose.

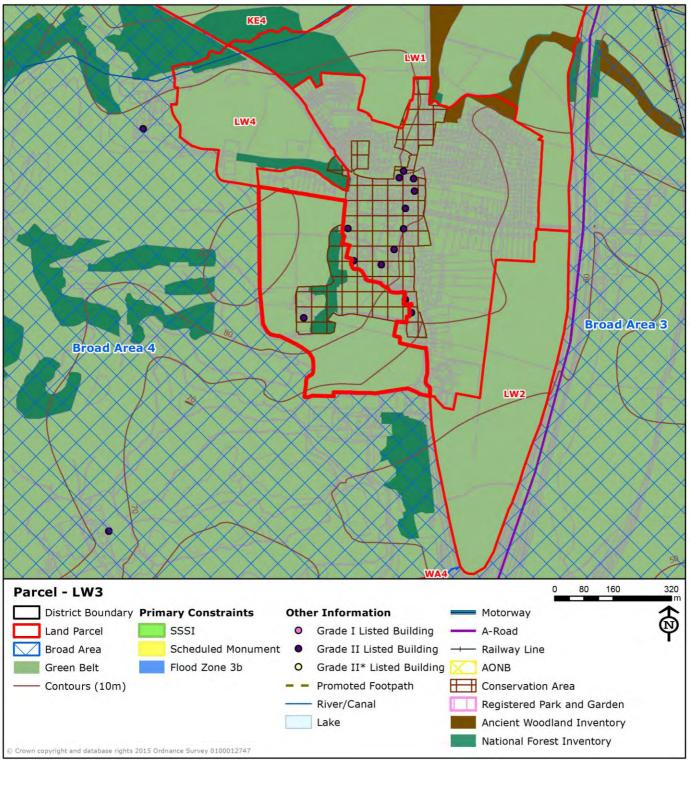
All Green Belt makes a strategic contribution to urban regeneration by restricting the land available for development and encouraging developers to seek out and recycle derelict / urban sites.

The Local Authorities involved in this review are covered by the Coventry and Warwickshire Housing Market Area (HMA). Defining the area as an HMA reflects the key functional linkages that operate between where people live and work and the household demand and preferences that define the area. As the whole Housing Market Area functions as one unit, this makes it difficult to accurately assess whether one individual parcel considered in isolation makes a more significant contribution than another to incentivising development on previously developed land. What can be said is that all parcels make an equally significant contribution to this purpose and are each given a score of 4.

| Land Parcel Ref: | LW2 | Main Authority: | Warwick District Council |
|------------------|-------------|-----------------|--------------------------|
| Parcel Type: | Land Parcel | | |

Score Summary

| Purpose 1 Score: | 3 /4 |
|------------------|--------|
| Purpose 2 Score: | 2 /4 |
| Purpose 3 Score: | 2 /4 |
| Purpose 4 Score: | 2 /4 |
| Purpose 5 Score: | 4 /4 |
| Total Score: | 13 /20 |



| Main Authority: | Warwick District Council |
|--------------------|--------------------------|
| | |
| Other Authorities: | N/A |

| Land Parcel Ref: | LW3 | Main Authority: | Warwick District Council | |
|------------------|-------------|-----------------|--------------------------|--|
| Parcel Type: | Land Parcel | | | |
| | | | | |

Purpose 1 - To check the unrestricted sprawl of large built-up areas

Issue 1a - Ribbon development

Does the parcel play a role in preventing ribbon development and/or has the Green Belt within the parcel already been compromised by ribbon development?

Score:

Notes:

The parcel plays some role in preventing ribbon development to the south along the western side of Warwick Road.

Issue 1b - Openness

Is the parcel free from development? Does the parcel have a sense of openness?

1

| Score: | |
|--------|--|
| | |

Notes:

The parcel contains a small collection of residential buildings in the centre of the parcel. These buildings compromise the openness of the Green belt within their immediate vicinity; however the majority of the parcel is made up of open agricultural fields and amenity grassland associated with the Golf Course.

| Land Parcel Ref: | LW3 | Main Authority: | Warwick District Council | |
|------------------|-------------|-----------------|--------------------------|--|
| Parcel Type: | Land Parcel | | | |
| | | | | |

Purpose 2 - To prevent neighbouring towns merging into one another

Issue 2a - Location of parcel and distance between neighbouring settlements

Is the parcel located within an existing settlement?

If no, what is the width of the gap between the settlements at the point that the parcel is intersected?

| Score: | 2 |
|--------|---|
| Score. | 2 |

Notes:

Measured from the edge of Leek Wooton along Warwick Road, Warwick lies roughly 1.8km to the south of Leek Wooton.

| Land Parcel Ref: | LW3 | Main Authority: | Warwick District Council | |
|------------------|-------------|-----------------|--------------------------|--|
| Parcel Type: | Land Parcel | | | |

Purpose 3 - To assist in the safeguarding of the countryside from encroachment

Issue 3a - Significance of existing urbanising influences

2

Does the parcel have the characteristics of countryside and/or connect to land with the characteristics of countryside?

| Has the parcel al | Iready been affected | by encroachment of | of urbanised built | t development? |
|-------------------|----------------------|--------------------|--------------------|----------------|

| Score: | |
|--------|--|
| 500101 | |

Notes:

The parcel contains a small collection of residential buildings in the centre of the parcel. These isolated buildings compromise the openness of the Green Belt within their immediate vicinity but are not considered to be urbanising influences on the countryside within the parcel.

Issue 3b - Significance of boundaries / features to contain development and prevent encroachment

Are there existing natural or man-made features / boundaries that would prevent encroachment in the long term? (These could be outside the parcel)

| Score: | 2 | |
|--------|---|--|
|--------|---|--|

Notes:

A large golf course lies to the south and west of the parcel; however, there are no significant boundaries which would prevent the village of Leek Wooton from encroaching upon the agricultural fields within the parcel or the golf course, both of which are considered to retain the characteristics of countryside.

| Land Parcel Ref: | LW3 | Main Authority: | Warwick District Council | |
|------------------|-------------|-----------------|--------------------------|--|
| Parcel Type: | Land Parcel | | | |

Purpose 4 - To preserve the setting and special character of historic towns

Issue 4a - Parcel forms an historical and/or visual setting to the historic town

Is the parcel partially or wholly within or adjacent to a Conservation Area within an historic town? Does the parcel have good intervisibility with the historic core of an historic town? ore: 2

Score:

Notes:

The parcel does not overlap with a Conservation Area within an historic town. There is good intervisibility with the historic core of Learnington Spa which lies to the south east. It is considered that this long range but clear intervisibility is a factor in the contribution of the parcel to the setting of Learnington Spa.

Land Parcel

Purpose 5 - To assist in urban regeneration by encouraging the recycling of derelict and other urban land

Issue 5a - The need to incentivise development on derelict and other urban land within settlements

All parcels make an equally significant contribution (+4) to this purpose.

All Green Belt makes a strategic contribution to urban regeneration by restricting the land available for development and encouraging developers to seek out and recycle derelict / urban sites.

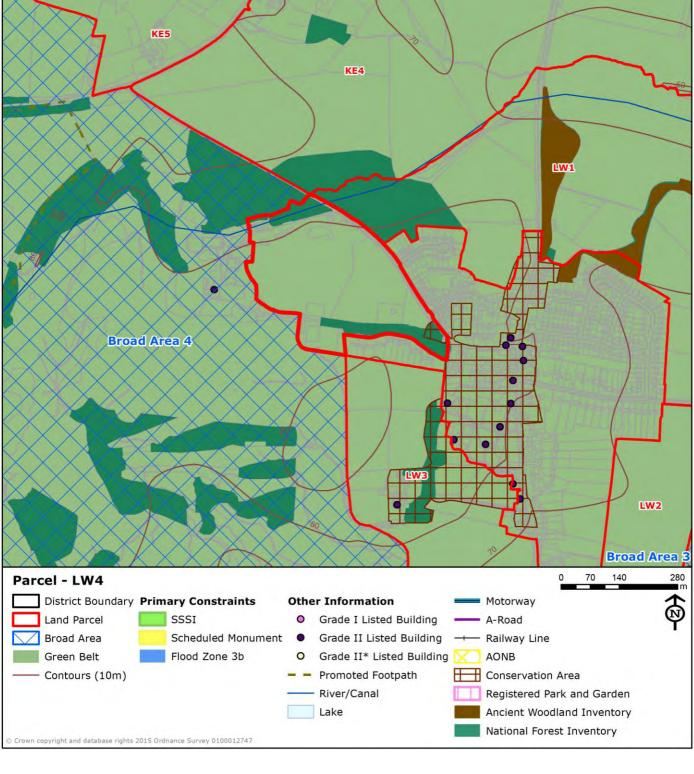
The Local Authorities involved in this review are covered by the Coventry and Warwickshire Housing Market Area (HMA). Defining the area as an HMA reflects the key functional linkages that operate between where people live and work and the household demand and preferences that define the area. As the whole Housing Market Area functions as one unit, this makes it difficult to accurately assess whether one individual parcel considered in isolation makes a more significant contribution than another to incentivising development on previously developed land. What can be said is that all parcels make an equally significant contribution to this purpose and are each given a score of 4.

| Land Parcel Ref: | LW3 | Main Authority: | Warwick District Council |
|------------------|-------------|-----------------|--------------------------|
| Parcel Type: | Land Parcel | | |

Score Summary

| Purpose 1 Score: | 2 /4 |
|------------------|--------|
| Purpose 2 Score: | 2 /4 |
| Purpose 3 Score: | 4 /4 |
| Purpose 4 Score: | 2 /4 |
| Purpose 5 Score: | 4 /4 |
| Total Score: | 14 /20 |





| Main Authority: | Warwick District Council | | | | |
|--------------------|--------------------------|--|--|--|--|
| | | | | | |
| Other Authorities: | N/A | | | | |
| | | | | | |

| Land Parcel Ref: | LW4 | Main Authority: | Warwick District Council | |
|------------------|-------------|-----------------|--------------------------|--|
| Parcel Type: | Land Parcel | | | |

Purpose 1 - To check the unrestricted sprawl of large built-up areas

Issue 1a - Ribbon development

Does the parcel play a role in preventing ribbon development and/or has the Green Belt within the parcel already been compromised by ribbon development?

Score:

Notes:

The parcel plays some role in preventing ribbon development to the north west of Leek Wooton along the western side of Woodcote Lane.

Issue 1b - Openness

Is the parcel free from development? Does the parcel have a sense of openness?

0

Notes:

"The parcel contains one isolated dwelling close to the existing urban edge of the Leek Wootten. The western half of the parcel has been wholly developed, which has effectively enclosed off the open central portion of the parcel from the wider Green Belt. The large multi-storey buildings are used by Warwickshire Police. Whilst these buildings are outside of the parcel they compromise the openness of the land within the western half of the parcel."

| Land Parcel Ref: | LW4 | Main Authority: | Warwick District Council | | |
|--|--|------------------------|---|--|--|
| Parcel Type: | Land Parcel | l | | | |
| Purpose 2 - To prevent neighbouring towns merging into one another | | | | | |
| Issue 2a - Locati | on of parcel and d | istance between neighb | oouring settlements | | |
| | cated within an exist ne width of the gap b | | t the point that the parcel is intersected? | | |

Notes:

The village of Hatton Park is located roughly 3.7km to the south east of the parcel.

| Land Parcel Ref: | LW4 | Main Authority: | Warwick District Council | |
|------------------|-------------|-----------------|--------------------------|--|
| Parcel Type: | Land Parcel | | | |

Purpose 3 - To assist in the safeguarding of the countryside from encroachment

Issue 3a - Significance of existing urbanising influences

Does the parcel have the characteristics of countryside and/or connect to land with the characteristics of countryside?

Has the parcel already been affected by encroachment of urbanised built development?

| Score: | |
|--------|--|
| | |

Notes:

The parcel contains one isolated dwelling close to the existing urban edge of the Leek Wooken. The western half of the parcel has been wholly developed. The large multi-storey buildings are used by Warwickshire Police and represent a significant urbanising influence within the Green Belt. In addition, these buildings wholly compromise the openness of the land within the western half of the parcel and affect the openness of the land within the rest of the parcel. However, the land in the centre of the parcel still retains some of the characteristics of countryside due to screening vegetation on the edge of the Warwickshire police complex.

Issue 3b - Significance of boundaries / features to contain development and prevent encroachment

Are there existing natural or man-made features / boundaries that would prevent encroachment in the long term? (These could be outside the parcel)

| Score: |
|--------|
|--------|

re: 2

1

Notes:

A small stream borders the northern edge of the parcel; however it is not considered significant enough to inhibit encroachment to the north. There are boundaries to the west or south of the parcel.

| Land Parcel Ref: | LW4 | Main Authority: | Warwick District Council | |
|------------------|-------------|-----------------|--------------------------|--|
| Parcel Type: | Land Parcel | | | |

Purpose 4 - To preserve the setting and special character of historic towns

Issue 4a - Parcel forms an historical and/or visual setting to the historic town

Is the parcel partially or wholly within or adjacent to a Conservation Area within an historic town? Does the parcel have good intervisibility with the historic core of an historic town? ore: 0

Score:

Notes:

The parcel does not overlap with a Conservation Area within an historic town. In addition, there is no intervisibility between the historic core of a historic town and the parcel.

Land Parcel

Purpose 5 - To assist in urban regeneration by encouraging the recycling of derelict and other urban land

Issue 5a - The need to incentivise development on derelict and other urban land within settlements

All parcels make an equally significant contribution (+4) to this purpose.

All Green Belt makes a strategic contribution to urban regeneration by restricting the land available for development and encouraging developers to seek out and recycle derelict / urban sites.

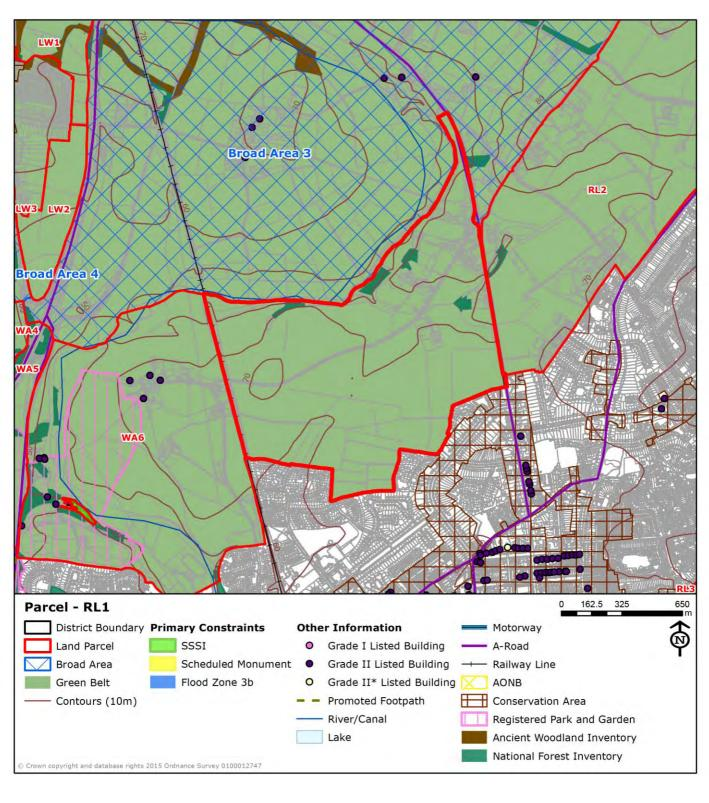
The Local Authorities involved in this review are covered by the Coventry and Warwickshire Housing Market Area (HMA). Defining the area as an HMA reflects the key functional linkages that operate between where people live and work and the household demand and preferences that define the area. As the whole Housing Market Area functions as one unit, this makes it difficult to accurately assess whether one individual parcel considered in isolation makes a more significant contribution than another to incentivising development on previously developed land. What can be said is that all parcels make an equally significant contribution to this purpose and are each given a score of 4.

| Land Parcel Ref: | LW4 | Main Authority: | Warwick District Council |
|------------------|-------------|-----------------|--------------------------|
| Parcel Type: | Land Parcel | | |

Score Summary

| Purpose 1 Score: | 1 /4 |
|------------------|--------|
| Purpose 2 Score: | 2 /4 |
| Purpose 3 Score: | 3 /4 |
| Purpose 4 Score: | 0 /4 |
| Purpose 5 Score: | 4 /4 |
| Total Score: | 10 /20 |





| Main Authority: | Warwick District Council |
|--------------------|--------------------------|
| | |
| Other Authorities: | N/A |
| | |

| Land Parcel Ref: | RL1 | Main Authority: | Warwick District Council | |
|------------------|-------------|-----------------|--------------------------|--|
| Parcel Type: | Land Parcel | | | |

Purpose 1 - To check the unrestricted sprawl of large built-up areas

Issue 1a - Ribbon development

Does the parcel play a role in preventing ribbon development and/or has the Green Belt within the parcel already been compromised by ribbon development?

Score:

Notes:

The parcel plays some role in preventing ribbon development along the eastern edge of the parcel which follows Kenilworth Road.

Issue 1b - Openness

Is the parcel free from development? Does the parcel have a sense of openness?

1

Notes:

All the development within the parcel is concentrated in the northern corner of the parcel. While the remaining areas of the parcel are open and free from development, the openness of the northern corner has been compromised by several large buildings, including Oak Medical Hospital (Warwickshire Nuffield) and Blackdown Clinic.

| Land Parcel Ref: | RL1 | Main Authority: | Warwick District Council | |
|------------------|-------------|-----------------|--------------------------|--|
| Parcel Type: | Land Parcel | | | |

Purpose 2 - To prevent neighbouring towns merging into one another

Issue 2a - Location of parcel and distance between neighbouring settlements

Is the parcel located within an existing settlement?

If no, what is the width of the gap between the settlements at the point that the parcel is intersected?

| Score: | 4 | |
|--------|---|--|
| | | |

Notes:

The parcel prevents Leamington Spa adjacent to the southern edge of the parcel from merging with the small village of Old Milverton adjacent to the western edge of the parcel on the other side of the railway line which runs along this edge of the parcel. Although the railway line plays a separating role development along the eastern side of the line up to Sandy Lane would effectively merge these two settlements. The distance between the two settlements is less than 1km along this western edge of the parcel. In totality, the parcel also separates the small village of Hill Wooton roughly 1.7km to the north (measured through the centre of the parcel) on the other side of the River Avon from merging with Leamington.

| Land Parcel Ref: | RL1 | Main Authority: | Warwick District Council | |
|------------------|-------------|-----------------|--------------------------|--|
| Parcel Type: | Land Parcel | | | |

Purpose 3 - To assist in the safeguarding of the countryside from encroachment

Issue 3a - Significance of existing urbanising influences

1

Does the parcel have the characteristics of countryside and/or connect to land with the characteristics of countryside?

Has the parcel already been affected by encroachment of urbanised built development?

Notes:

All the development within the parcel is concentrated in the northern corner of the parcel. While the remaining areas of the parcel retain the character of countryside, are open and free from development, the areas around the Oak Medical Hospital (Warwickshire Nuffield) and Blackdown Clinic are less open and somewhat urbanised by the areas of hardstanding and large buildings associated with these developments.

Issue 3b - Significance of boundaries / features to contain development and prevent encroachment

Are there existing natural or man-made features / boundaries that would prevent encroachment in the long term? (These could be outside the parcel)

| Score: 1 | |
|-----------------|--|
|-----------------|--|

Notes:

The River Avon meanders to the north of the parcel and protects the countryside on its northern bank from encroachment from Leamington. A railway line borders the western side of the parcel preventing encroachment of the countryside to the west. However, the railway runs perpendicularly to the urban edge of Leamington and does little to prevent encroachment of the countryside within the parcel up to the edge of the River Avon. Furthermore, the River Avon is a significant distance from the urban edge of Leamington meaning that it plays no role in protecting the countryside within the parcel from encroachment. Therefore, both boundaries are considered to be less significant.

| Land Parcel Ref: | RL1 | Main Authority: | Warwick District Council | |
|------------------|-------------|-----------------|--------------------------|--|
| Parcel Type: | Land Parcel | | | |

Purpose 4 - To preserve the setting and special character of historic towns

Issue 4a - Parcel forms an historical and/or visual setting to the historic town

Is the parcel partially or wholly within or adjacent to a Conservation Area within an historic town? Does the parcel have good intervisibility with the historic core of an historic town? ore: 4

Score:

Notes:

The parcel borders the Learnington Spa Conservation Area which runs into the core of this historic town. In addition, on the areas of high ground within the parcel, there is good intervisibility with the historic core of the town which lies to the south.

Land Parcel

Purpose 5 - To assist in urban regeneration by encouraging the recycling of derelict and other urban land

Issue 5a - The need to incentivise development on derelict and other urban land within settlements

All parcels make an equally significant contribution (+4) to this purpose.


All Green Belt makes a strategic contribution to urban regeneration by restricting the land available for development and encouraging developers to seek out and recycle derelict / urban sites.

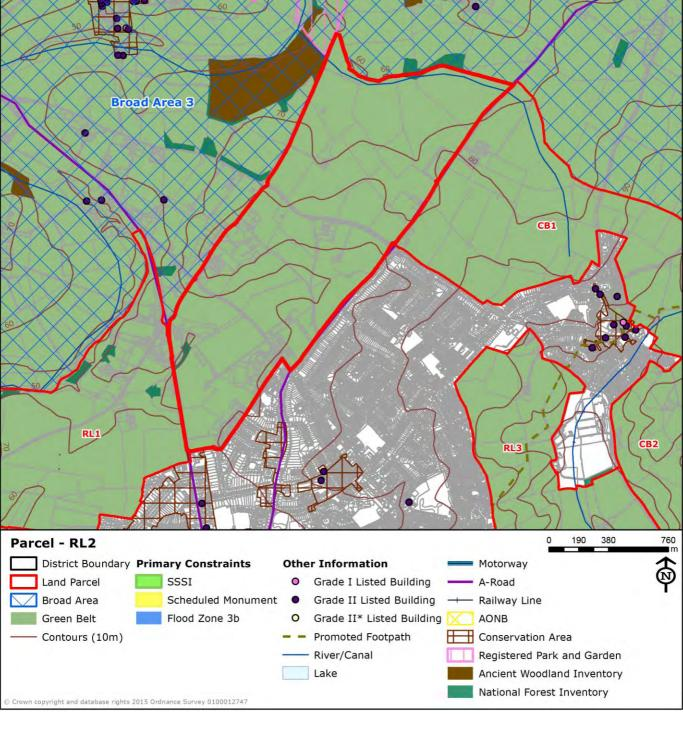
The Local Authorities involved in this review are covered by the Coventry and Warwickshire Housing Market Area (HMA). Defining the area as an HMA reflects the key functional linkages that operate between where people live and work and the household demand and preferences that define the area. As the whole Housing Market Area functions as one unit, this makes it difficult to accurately assess whether one individual parcel considered in isolation makes a more significant contribution than another to incentivising development on previously developed land. What can be said is that all parcels make an equally significant contribution to this purpose and are each given a score of 4.

| Land Parcel Ref: | RL1 | Main Authority: | Warwick District Council |
|------------------|-------------|-----------------|--------------------------|
| Parcel Type: | Land Parcel | | |

Score Summary

| Purpose 1 Score: | 2 /4 |
|------------------|--------|
| Purpose 2 Score: | 4 /4 |
| Purpose 3 Score: | 2 /4 |
| Purpose 4 Score: | 4 /4 |
| Purpose 5 Score: | 4 /4 |
| Total Score: | 16 /20 |





| Main Authority: | Warwick District Council | | |
|--------------------|--------------------------|--|--|
| Other Authorities: | N/A | | |

| Land Parcel Ref: | RL2 | Main Authority: | Warwick District Council | |
|------------------|-------------|-----------------|--------------------------|--|
| Parcel Type: | Land Parcel | | | |

Purpose 1 - To check the unrestricted sprawl of large built-up areas

Issue 1a - Ribbon development

Does the parcel play a role in preventing ribbon development and/or has the Green Belt within the parcel already been compromised by ribbon development? 2

Score:

Notes:

The parcel plays a role in preventing ribbon development along several roads leading out of Cubbington and the north of Leamington Spa: Leicester Lane, West Hill Road, Kenilworth Road and Sandy Lane.

Issue 1b - Openness

Is the parcel free from development? Does the parcel have a sense of openness?

1

Notes:

Large parts of the parcel, particularly the northern half, are free from development and open. There is a greater concentration of development south of West Hill Road, including isolated dwellings and farm buildings. There are to more significant pockets of development which compromise the openness of the Green Belt to a greater extent in the southernmost third of the parcel: North Learnington Secondary School and Blackdown Hall.

| Land Parcel Ref: | RL2 | Main Authority: | Warwick District Council | |
|------------------|-------------|-----------------|--------------------------|--|
| Parcel Type: | Land Parcel | | | |

Purpose 2 - To prevent neighbouring towns merging into one another

Issue 2a - Location of parcel and distance between neighbouring settlements

Is the parcel located within an existing settlement?

If no, what is the width of the gap between the settlements at the point that the parcel is intersected?

| Score: 4 | |
|-----------------|--|
|-----------------|--|

Notes:

Measured along Sandy Lane which runs perpendicular to the edge of Leamington Spa through the southern half of the parcel, Leamington Spa sits roughly 700m from the edge of Blackdown, a small settlement made up of a collection of large detached buildings, many of which are dwellings and including Oak Medical Hospital. The parcel also sits between the northern side of Leamington Spa and the National Agricultural Centre at Stoneleigh which measured from the northern tip of Leamington is roughly 2.2km to the north. Measured from the same point, the village of Ashow is located roughly 2.1km to the north west.

| Land Parcel Ref: | RL2 | Main Authority: | Warwick District Council | |
|------------------|-------------|-----------------|--------------------------|--|
| Parcel Type: | Land Parcel | | | |

Purpose 3 - To assist in the safeguarding of the countryside from encroachment

Issue 3a - Significance of existing urbanising influences

1

Does the parcel have the characteristics of countryside and/or connect to land with the characteristics of countryside?

Has the parcel already been affected by encroachment of urbanised built development?

| ~ | |
|--------|--|
| Score: | |

Notes:

Large parts of the parcel, particularly the northern half, are free from development, open and have the characteristics of the countryside. There is a greater concentration of development south of West Hill Road. The North Learnington Secondary School, Blackdown Hall and the buildings to the east of Oak Medical Hospital on the A452 represent urbanising influences which represent significant areas of encroachment in to the Green Belt.

Issue 3b - Significance of boundaries / features to contain development and prevent encroachment

Are there existing natural or man-made features / boundaries that would prevent encroachment in the long term? (These could be outside the parcel)

| Score: | 1 | |
|--------|---|--|
|--------|---|--|

Notes:

The River Avon meanders to the north west of the parcel and protects the countryside on its western bank from encroachment from Leamington. Furthermore, a small tributary of the River Avon runs along the northern border of the parcel. However, these boundaries are a significant distance from the existing edge of Leamington and therefore are not considered to protect the significant area of countryside within the parcel from encroachment.

| Land Parcel Ref: | RL2 | Main Authority: | Warwick District Council | |
|------------------|-------------|-----------------|--------------------------|--|
| Parcel Type: | Land Parcel | | | |

Purpose 4 - To preserve the setting and special character of historic towns

Issue 4a - Parcel forms an historical and/or visual setting to the historic town

Is the parcel partially or wholly within or adjacent to a Conservation Area within an historic town? Does the parcel have good intervisibility with the historic core of an historic town? ore: 2

Score:

Notes:

The parcel does not overlap with a Conservation Area within an historic town. From the footpath to the west of West Hill Farm, off West Hill Road, it is possible to see All Saints Church in the historic core of Learnington Spa. A little further along, there are clear views to St Marys Church in the historic core of Warwick.

Land Parcel

Purpose 5 - To assist in urban regeneration by encouraging the recycling of derelict and other urban land

Issue 5a - The need to incentivise development on derelict and other urban land within settlements

All parcels make an equally significant contribution (+4) to this purpose.

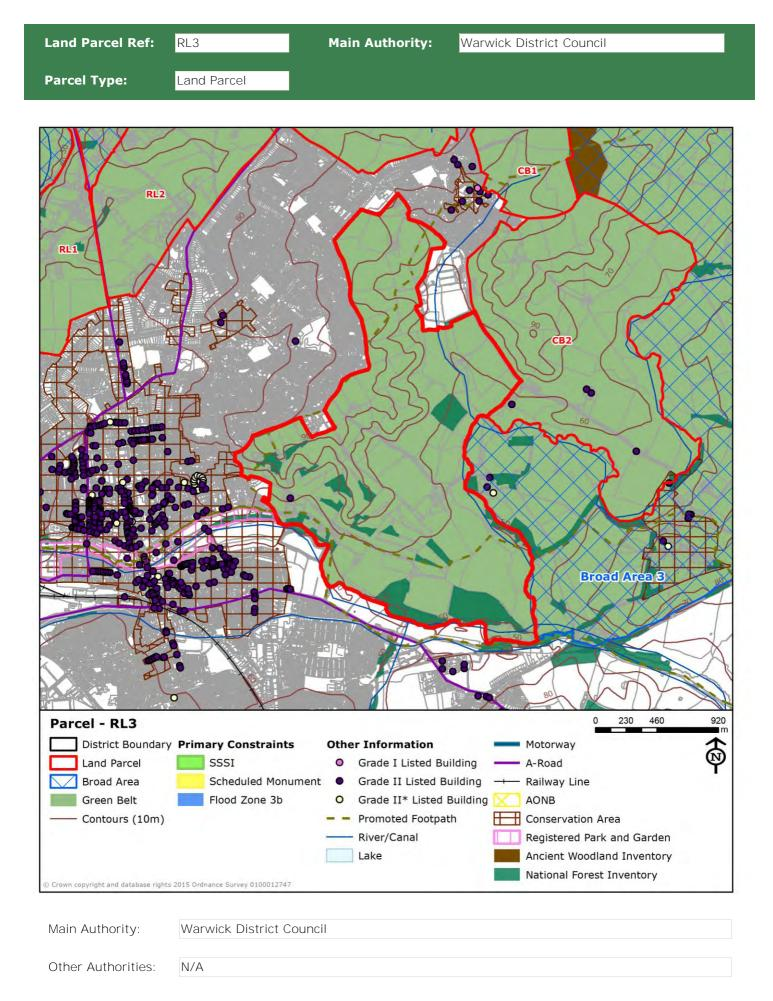
All Green Belt makes a strategic contribution to urban regeneration by restricting the land available for development and encouraging developers to seek out and recycle derelict / urban sites.

The Local Authorities involved in this review are covered by the Coventry and Warwickshire Housing Market Area (HMA). Defining the area as an HMA reflects the key functional linkages that operate between where people live and work and the household demand and preferences that define the area. As the whole Housing Market Area functions as one unit, this makes it difficult to accurately assess whether one individual parcel considered in isolation makes a more significant contribution than another to incentivising development on previously developed land. What can be said is that all parcels make an equally significant contribution to this purpose and are each given a score of 4.

| Land Parcel Ref: | RL2 | Main Authority: | Warwick District Council |
|------------------|-------------|-----------------|--------------------------|
| Parcel Type: | Land Parcel | | |

Score Summary

| Purpose 1 Score: | 3 /4 |
|------------------|--------|
| Purpose 2 Score: | 4 /4 |
| Purpose 3 Score: | 2 /4 |
| Purpose 4 Score: | 2 /4 |
| Purpose 5 Score: | 4 /4 |
| Total Score: | 15 /20 |



| Land Parcel Ref: | RL3 | Main Authority: | Warwick District Council | |
|------------------|-------------|-----------------|--------------------------|--|
| Parcel Type: | Land Parcel | | | |

Purpose 1 - To check the unrestricted sprawl of large built-up areas

Issue 1a - Ribbon development

Does the parcel play a role in preventing ribbon development and/or has the Green Belt within the parcel already been compromised by ribbon development?

Score:

Notes:

The parcel plays some role in preventing further ribbon development along the western edge of Welsh Road towards the village of Offchurch.

Issue 1b - Openness

Is the parcel free from development? Does the parcel have a sense of openness?

1

|--|

Notes:

The majority of the parcel is free from development and open. Several large dwellings and small clusters of farm buildings are scattered throughout the parcel. These large buildings compromise the openness of the Green Belt within their immediate vicinity; however, the openness of the wider Green Belt remains uncompromised.

| Land Parcel Ref: | RL3 | Main Authority: | Warwick District Council | |
|------------------|-------------|-----------------|--------------------------|--|
| Parcel Type: | Land Parcel | | | |

Purpose 2 - To prevent neighbouring towns merging into one another

Issue 2a - Location of parcel and distance between neighbouring settlements

Is the parcel located within an existing settlement?

If no, what is the width of the gap between the settlements at the point that the parcel is intersected?

Notes:

The parcel sits between the town of Royal Learnington Spa and the village of Offchurch to the east. Measured from Campion Hills on the western edge of the parcel with Royal Learnington Spa, the distance between the two settlements is 2.5km. Furthermore, the northern portion of the parcel separates the majority of the village of Cubbington from Royal Learnington Spa. Both Cubbington and Royal Learnington Spa are joined to the north of the parcel; however, the Green Belt between them is playing an important role in protecting what remains of the gap between the two parcels.

| Land Parcel Ref: | RL3 | Main Authority: | Warwick District Council | |
|------------------|-------------|-----------------|--------------------------|--|
| Parcel Type: | Land Parcel | | | |

Purpose 3 - To assist in the safeguarding of the countryside from encroachment

Issue 3a - Significance of existing urbanising influences

1

Does the parcel have the characteristics of countryside and/or connect to land with the characteristics of countryside?

Has the parcel already been affected by encroachment of urbanised built development?

| Score: | |
|--------|--|
| 300101 | |

Notes:

The majority of the parcel is free from development and open. Several large dwellings and small clusters of farm buildings are scattered throughout the parcel. These large buildings compromise the openness of the Green Belt within their immediate vicinity; however, the openness of the wider Green Belt remains uncompromised. Few of the buildings represent urbanising influences that encroach upon the countryside within the parcel.

Issue 3b - Significance of boundaries / features to contain development and prevent encroachment

Are there existing natural or man-made features / boundaries that would prevent encroachment in the long term? (These could be outside the parcel)

|--|

Notes:

The southern and a portion of the eastern border of the parcel is bordered by the River Leam, which contains a wide floodplain that is unsuitable for the majority of development. This helps to prevent some encroachment of the countryside to the east. However, this significant boundary is a significant distance from the existing urban edge of Royal Leamington Spa, meaning that the Green Belt within the parcel is contributing to protecting a significant area of countryside from encroachment. Furthermore, this significant boundary does not help to prevent encroachment of the countryside to the east of Welsh Road and, for the majority of its course along the southern border of the parcel, it sits close to the edge of Royal Leamington Spa.

| Land Parcel Ref: | RL3 | Main Authority: | Warwick District Council | |
|------------------|-------------|-----------------|--------------------------|--|
| Parcel Type: | Land Parcel | | | |

Purpose 4 - To preserve the setting and special character of historic towns

Issue 4a - Parcel forms an historical and/or visual setting to the historic town

Is the parcel partially or wholly within or adjacent to a Conservation Area within an historic town? Does the parcel have good intervisibility with the historic core of an historic town? ore: 4

Score:

Notes:

The parcel is adjacent to the Royal Learnington Spa Conservation Area within the historic town of Royal Learnington Spa. The parcel contains areas of high ground which offer viewpoints in to the core of this historic town. Therefore, the parcel is considered to contribute to the setting of this historic town.

Land Parcel

Purpose 5 - To assist in urban regeneration by encouraging the recycling of derelict and other urban land

Issue 5a - The need to incentivise development on derelict and other urban land within settlements

All parcels make an equally significant contribution (+4) to this purpose.

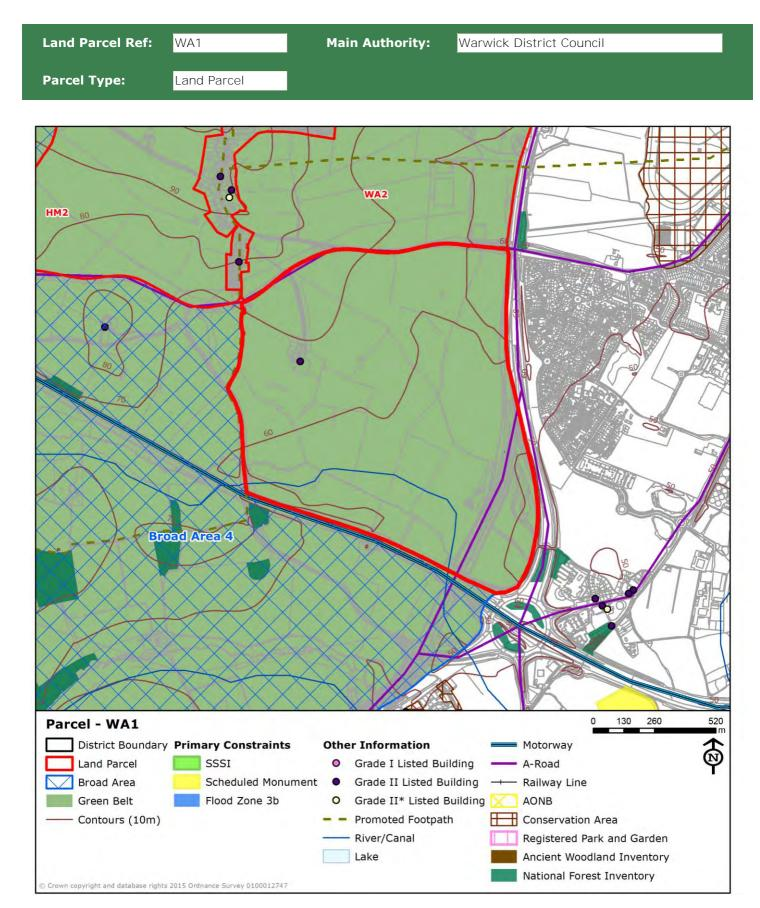
All Green Belt makes a strategic contribution to urban regeneration by restricting the land available for development and encouraging developers to seek out and recycle derelict / urban sites.

The Local Authorities involved in this review are covered by the Coventry and Warwickshire Housing Market Area (HMA). Defining the area as an HMA reflects the key functional linkages that operate between where people live and work and the household demand and preferences that define the area. As the whole Housing Market Area functions as one unit, this makes it difficult to accurately assess whether one individual parcel considered in isolation makes a more significant contribution than another to incentivising development on previously developed land. What can be said is that all parcels make an equally significant contribution to this purpose and are each given a score of 4.

| Land Parcel Ref: | RL3 | Main Authority: | Warwick District Council |
|------------------|-------------|-----------------|--------------------------|
| Parcel Type: | Land Parcel | | |

Score Summary

| Purpose 1 Score: | 2 /4 |
|------------------|--------|
| Purpose 2 Score: | 2 /4 |
| Purpose 3 Score: | 3 /4 |
| Purpose 4 Score: | 4 /4 |
| Purpose 5 Score: | 4 /4 |
| Total Score: | 15 /20 |



| Main Authority: | Warwick District Council |
|--------------------|--------------------------|
| Other Authorities: | N/A |
| | |

| Land Parcel Ref: | WA1 | Main Authority: | Warwick District Council | |
|------------------|-------------|-----------------|--------------------------|--|
| Parcel Type: | Land Parcel | | | |

Purpose 1 - To check the unrestricted sprawl of large built-up areas

Issue 1a - Ribbon development

Does the parcel play a role in preventing ribbon development and/or has the Green Belt within the parcel already been compromised by ribbon development? 0

Score:

Notes:

The parcel plays no role in preventing ribbon development. The parcel does not border the village of Hampton Magna to the north; the A46 forms the eastern edge of the parcel, preventing sprawling ribbon development form Warwick and the M40 forms the southern boundary of the parcel.

Issue 1b - Openness

Is the parcel free from development? Does the parcel have a sense of openness?

1

| Score: | |
|--------|--|
| | |

Notes:

There are a few detached dwellings in the north western corner of the parcel on the southern side of Henley Road close to the village of Hampton Magana. In addition, a large cluster of farm buildings sits in the centre of the parcel. The buildings associated with these developments compromise the openness of the Green Belt within their immediate vicinity. Furthermore, the A467 (Warwick by pass) cuts through the south western corner of the parcel and the M40 forms the southern boundary of the parcel. These two significant route ways also compromise the openness of the Green belt within their immediate vicinity. However, the vast majority of the Green Belt within the parcel remains open and free from development.

| Land Parcel Ref: | WA1 | Main Authority: | Warwick District Council | |
|------------------|-------------|-----------------|--------------------------|--|
| Parcel Type: | Land Parcel | | | |

Purpose 2 - To prevent neighbouring towns merging into one another

Issue 2a - Location of parcel and distance between neighbouring settlements

Is the parcel located within an existing settlement?

If no, what is the width of the gap between the settlements at the point that the parcel is intersected?

| Score: 2 |
|-----------------|
|-----------------|

Notes:

The parcel sits between the village of Hampton Manga to the west and the town of Warwick to the east. Measured along Henley Road which forms the northern edge of the parcel, the distance between the two settlements is roughly 1.2km.

| Land Parcel Ref: | WA1 | Main Authority: | Warwick District Council | |
|------------------|-------------|-----------------|--------------------------|--|
| Parcel Type: | Land Parcel | | | |

Purpose 3 - To assist in the safeguarding of the countryside from encroachment

Issue 3a - Significance of existing urbanising influences

Does the parcel have the characteristics of countryside and/or connect to land with the characteristics of countryside?

Has the parcel already been affected by encroachment of urbanised built development?

| Score: | |
|--------|--|
| 000101 | |

2

Notes:

The majority of the Green Belt within the parcel remains open and free from development. The development which does sit within the parcel - detached dwellings and farm buildings - is consistent with the rural character of the countryside within the Warwickshire. Therefore, none of the built development within the parcel is considered to be an urbanising influence and therefore encroachment on the countryside.

Issue 3b - Significance of boundaries / features to contain development and prevent encroachment

Are there existing natural or man-made features / boundaries that would prevent encroachment in the long term? (These could be outside the parcel)

| Score: | 2 | |
|--------|---|--|
| | | |

Notes:

The A46 (Warwick by pass) along the eastern border of the parcel and the M40 represent permanent defensible boundaries inhibiting the encroachment of the countryside from Warwick within the parcel and to the south. Development within the parcel would represent a significant breach of these defensible boundaries and would constitute encroachment of the corridor of countryside within the parcel between Warwick and the village of Hampton Magna. The parcel has a small brook (Horse Brook) running through its southern half. The brook also helps to prevent encroachment of the countryside to the southwards; however the countryside within the other two thirds of the parcel is not protected. This represents a significant area of countryside which is vulnerable to encroachment from the village of Hampton Magna to the north.

| Land Parcel Ref: | WA1 | Main Authority: | Warwick District Council |
|------------------|-------------|-----------------|--------------------------|
| Parcel Type: | Land Parcel | l | |

Purpose 4 - To preserve the setting and special character of historic towns

Issue 4a - Parcel forms an historical and/or visual setting to the historic town

Is the parcel partially or wholly within or adjacent to a Conservation Area within an historic town? Does the parcel have good intervisibility with the historic core of an historic town? ore: 2

Score:

Notes:

The parcel does not overlap with a Conservation Area within an historic town. However, there is good intervisibility with the Warwick Conservation Area which represents the historic core of this historic town.

Land Parcel

Purpose 5 - To assist in urban regeneration by encouraging the recycling of derelict and other urban land

Issue 5a - The need to incentivise development on derelict and other urban land within settlements

All parcels make an equally significant contribution (+4) to this purpose.

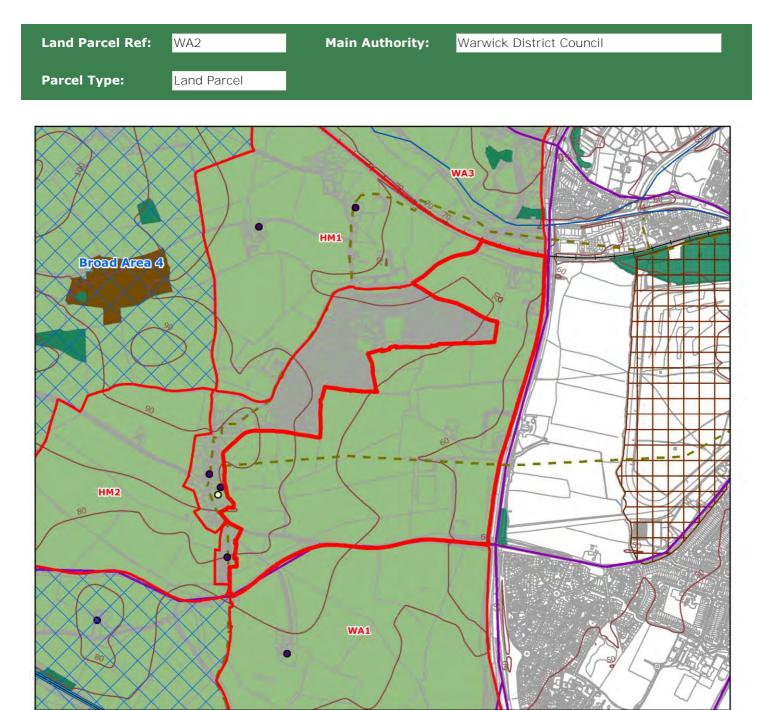
All Green Belt makes a strategic contribution to urban regeneration by restricting the land available for development and encouraging developers to seek out and recycle derelict / urban sites.

The Local Authorities involved in this review are covered by the Coventry and Warwickshire Housing Market Area (HMA). Defining the area as an HMA reflects the key functional linkages that operate between where people live and work and the household demand and preferences that define the area. As the whole Housing Market Area functions as one unit, this makes it difficult to accurately assess whether one individual parcel considered in isolation makes a more significant contribution than another to incentivising development on previously developed land. What can be said is that all parcels make an equally significant contribution to this purpose and are each given a score of 4.

| Land Parcel Ref: | WA1 | Main Authority: | Warwick District Council |
|------------------|-------------|-----------------|--------------------------|
| Parcel Type: | Land Parcel | | |

Score Summary

| Purpose 1 Score: | 1 /4 |
|------------------|--------|
| Purpose 2 Score: | 2 /4 |
| Purpose 3 Score: | 4 /4 |
| Purpose 4 Score: | 2 /4 |
| Purpose 5 Score: | 4 /4 |
| Total Score: | 13 /20 |



| Parcel - WA2 | | | 0 135 270 | 540 |
|---|---------------------------------|---------------------------------------|----------------------------|-----|
| District Boundary | Primary Constraints | Other Information | | 1 |
| Land Parcel | SSSI | • Grade I Listed Building | A-Road | ඁ෯ |
| CC Broad Area | Scheduled Monument | • Grade II Listed Building | Railway Line | |
| Green Belt | Flood Zone 3b | O Grade II* Listed Building | AONB | |
| Contours (10m) | | Promoted Footpath | Conservation Area | |
| | | River/Canal | Registered Park and Garden | |
| | | Lake | Ancient Woodland Inventory | |
| © Crown copyright and database rights 2 | 2015 Ordnance Survey 0100012747 | | National Forest Inventory | |
| | | | | |
| | | | | |

| Main Authority: | Warwick District Council | | |
|--------------------|--------------------------|--|--|
| | | | |
| Other Authorities: | N/A | | |
| | | | |

| Land Parcel Ref: | WA2 | Main Authority: | Warwick District Council | |
|------------------|-------------|-----------------|--------------------------|--|
| Parcel Type: | Land Parcel | | | |

Purpose 1 - To check the unrestricted sprawl of large built-up areas

Issue 1a - Ribbon development

Does the parcel play a role in preventing ribbon development and/or has the Green Belt within the parcel already been compromised by ribbon development? 2

Score:

Notes:

The parcel plays a role in preventing ribbon development eastwards along the northern edge of Hampton Road to the south and the along the southern edge of Old Budbrooke Road to the north.

Issue 1b - Openness

Is the parcel free from development? Does the parcel have a sense of openness?

1

Notes:

The parcel contains development in its eastern half along the edge of the Warwick by pass. The developments include a petrol station, clusters of farm buildings, buildings associated with some outdoor sports pitches and isolated dwellings. These developments compromise the openness of the Green Belt within their immediate vicinity of the parcel; however, the wider Green Belt within the parcel remains relatively open.

| Land Parcel Ref: | WA2 | Main Authority: | Warwick District Council | |
|------------------|-------------|-----------------|--------------------------|--|
| Parcel Type: | Land Parcel | | | |
| | | | | |

Purpose 2 - To prevent neighbouring towns merging into one another

Issue 2a - Location of parcel and distance between neighbouring settlements

Is the parcel located within an existing settlement?

If no, what is the width of the gap between the settlements at the point that the parcel is intersected?

| Score: | 4 |
|--------|---|
|--------|---|

Notes:

The parcel sits between the village of Hampton Manga to the west and the town of Warwick to the east. Measured from the easternmost extent of the village, the distance between the two settlements is less than 1km.

| Land Parcel Ref: | WA2 | Main Authority: | Warwick District Council | |
|------------------|-------------|-----------------|--------------------------|--|
| Parcel Type: | Land Parcel | | | |

Purpose 3 - To assist in the safeguarding of the countryside from encroachment

Issue 3a - Significance of existing urbanising influences

1

Does the parcel have the characteristics of countryside and/or connect to land with the characteristics of countryside?

Has the parcel already been affected by encroachment of urbanised built development?

| Score: | |
|--------|--|
| | |

Notes:

The parcel contains development in its eastern half along the edge of the Warwick by pass. The developments which represent urbanising influences and therefore encroachment of the countryside within the parcel include a petrol station, and some buildings associated with some outdoor sports pitches. These developments compromise the openness of the Green Belt within their immediate vicinity of the parcel; however, the wider Green Belt within the parcel remains relatively open and rural in character.

Issue 3b - Significance of boundaries / features to contain development and prevent encroachment

Are there existing natural or man-made features / boundaries that would prevent encroachment in the long term? (These could be outside the parcel)

| Score: 1 | |
|-----------------|--|
|-----------------|--|

Notes:

The Warwick by pass along the eastern border of the parcel prevents encroachment in to the countryside containing Warwick golf course and Warwick Conservation Area directly to the east. However, in parts this significant boundary is a significant distance from the existing urban edge of the village of Hampton Magna, meaning that the Green Belt within the parcel is contributing to protecting a significant area of countryside from encroachment. While the railway line and Grand Union Canal are in close proximity to the northern border of the parcel, the do not protect any countryside from encroachment from Hampton Magna because Warwick lies adjacent to them.

| Land Parcel Ref: | WA2 | Main Authority: | Warwick District Council |
|------------------|-------------|-----------------|--------------------------|
| Parcel Type: | Land Parcel | | |

Purpose 4 - To preserve the setting and special character of historic towns

Issue 4a - Parcel forms an historical and/or visual setting to the historic town

Is the parcel partially or wholly within or adjacent to a Conservation Area within an historic town? Does the parcel have good intervisibility with the historic core of an historic town? ore: 2

Score:

Notes:

The parcel does not overlap with a Conservation Area within an historic town. However, there is good intervisibility with the Warwick Conservation Area (located less than 450m to the east), including several of its listed buildings can be viewed from within the parcel, for example from Gould Road in Hampton Magna. The Warwick Conservation Area represents the historic core of this historic town.

Land Parcel

Purpose 5 - To assist in urban regeneration by encouraging the recycling of derelict and other urban land

Issue 5a - The need to incentivise development on derelict and other urban land within settlements

All parcels make an equally significant contribution (+4) to this purpose.

All Green Belt makes a strategic contribution to urban regeneration by restricting the land available for development and encouraging developers to seek out and recycle derelict / urban sites.

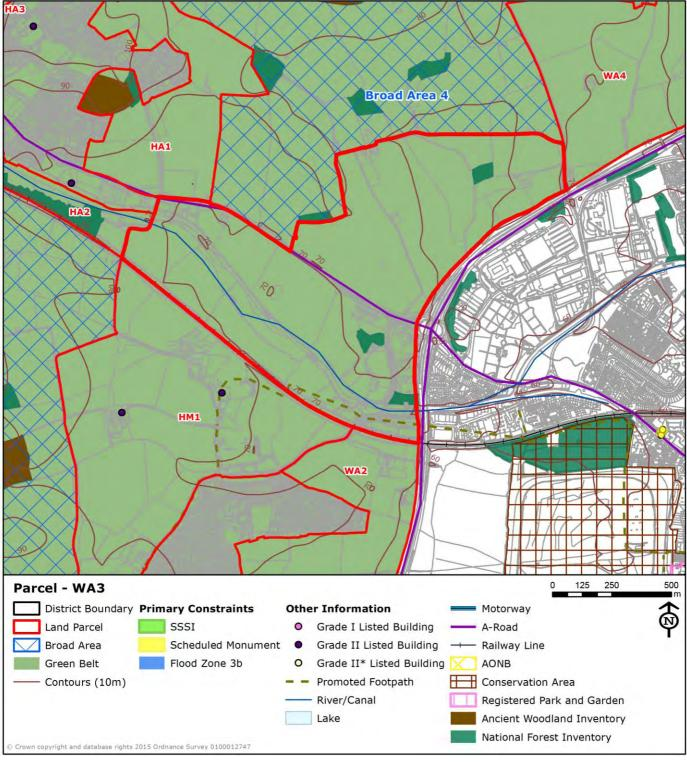
The Local Authorities involved in this review are covered by the Coventry and Warwickshire Housing Market Area (HMA). Defining the area as an HMA reflects the key functional linkages that operate between where people live and work and the household demand and preferences that define the area. As the whole Housing Market Area functions as one unit, this makes it difficult to accurately assess whether one individual parcel considered in isolation makes a more significant contribution than another to incentivising development on previously developed land. What can be said is that all parcels make an equally significant contribution to this purpose and are each given a score of 4.

| Land Parcel Ref: | WA2 | Main Authority: | Warwick District Council |
|------------------|-------------|-----------------|--------------------------|
| Parcel Type: | Land Parcel | | |

Score Summary

| Purpose 1 Score: | 3 /4 |
|------------------|--------|
| Purpose 2 Score: | 4 /4 |
| Purpose 3 Score: | 2 /4 |
| Purpose 4 Score: | 2 /4 |
| Purpose 5 Score: | 4 /4 |
| Total Score: | 15 /20 |





| Main Authority: | Warwick District Council |
|--------------------|--------------------------|
| | |
| Other Authorities: | N/A |
| | |

| Land Parcel Ref: | WA3 | Main Authority: | Warwick District Council | |
|------------------|-------------|-----------------|--------------------------|--|
| Parcel Type: | Land Parcel | | | |

Purpose 1 - To check the unrestricted sprawl of large built-up areas

Issue 1a - Ribbon development

Does the parcel play a role in preventing ribbon development and/or has the Green Belt within the parcel already been compromised by ribbon development? 2

Score:

Notes:

The parcel plays a role in preventing ribbon development along Birmingham Road which runs through the centre of the parcel. Some residential ribbon development has already occurred along the southern side of the road leading out of Warwick; however, there is potential for more.

Issue 1b - Openness

Is the parcel free from development? Does the parcel have a sense of openness?

1

| Score: |
|--------|
| |

Notes:

The openness of the Green Belt land in between Old Budbrooke Road and the A46 has been wholly compromised by significant development, including Warwickshire County Council buildings, Warwick Parkway Railway station and some large detached dwellings in the northern portion of this part of the parcel. However, many of these buildings are well screened by vegetation and the rest of the land within the parcel is largely undeveloped, with the exception of a few detached dwellings and farms.

| Land Parcel Ref: | WA3 | Main Authority: | Warwick District Council | |
|------------------|-------------|-----------------|--------------------------|--|
| Parcel Type: | Land Parcel | | | |

Purpose 2 - To prevent neighbouring towns merging into one another

Issue 2a - Location of parcel and distance between neighbouring settlements

Is the parcel located within an existing settlement?

If no, what is the width of the gap between the settlements at the point that the parcel is intersected?

| Score: | 2 |
|--------|---|
|--------|---|

Notes:

Measured along Birmingham Road which runs through the parcel, the village of Hatton Park is located roughly 1.4km away from the urban edge of Warwick on the eastern side of the A46. The village of Hampton Magna is located closer to the urban edge of Warwick; however the railway line at the southern edge of the parcel represents a defensible boundary which would steer any sprawling development from Warwick within the parcel north west wards towards Hatton Park.

| Land Parcel Ref: | WA3 | Main Authority: | Warwick District Council | |
|------------------|-------------|-----------------|--------------------------|--|
| Parcel Type: | Land Parcel | | | |

Purpose 3 - To assist in the safeguarding of the countryside from encroachment

Issue 3a - Significance of existing urbanising influences

1

Does the parcel have the characteristics of countryside and/or connect to land with the characteristics of countryside?

Has the parcel already been affected by encroachment of urbanised built development?

Notes:

The openness of the Green Belt land in between Old Budbrooke Road and the A46 has been wholly compromised by significant urbanising development, including Warwickshire County Council buildings, Warwick Parkway Railway station and some large detached dwellings in the northern portion of this part of the parcel. These developments constitute a significant breach of the urban edge of Warwick which has been largely retained by the A46 (Warwick by pass). However, the rest of the land within the parcel is largely undeveloped with the exception of a few detached dwellings and farms, none of which represent urbanising influences and therefore encroachment on the remaining uncompromised countryside.

Issue 3b - Significance of boundaries / features to contain development and prevent encroachment

Are there existing natural or man-made features / boundaries that would prevent encroachment in the long term? (These could be outside the parcel)

| Score: | 2 |
|--------|---|
| | |

Notes:

The A46 (Warwick by pass) along the eastern border of the parcel represents a permanent defensible boundary inhibiting the encroachment of the countryside from Warwick. However, this boundary has been breached by the development between Old Budbrooke Road and the A46 within the parcel, undermining its role in preventing encroachment of the countryside. The southern edge of the parcel is bordered by a railway line which helps to protect encroachment of the countryside to the south. Furthermore, the Grand Union Canal runs parallel to the railway line through the centre of the parcel. Both the railway line and the canal are perpendicular to the urban edges of Warwick and the village of Hatton Park to the north west, limiting their role in helping to protect the countryside within the parcel. As there are no other significant boundaries helping to protect the countryside within the parcel from encroachment, the Green Belt designation represents the principle means of the protection of the countryside within the parcel.

| Land Parcel Ref: | WA3 | Main Authority: | Warwick District Council | |
|------------------|-------------|-----------------|--------------------------|--|
| Parcel Type: | Land Parcel | | | |

Purpose 4 - To preserve the setting and special character of historic towns

Issue 4a - Parcel forms an historical and/or visual setting to the historic town

Is the parcel partially or wholly within or adjacent to a Conservation Area within an historic town? Does the parcel have good intervisibility with the historic core of an historic town? ore: 2

Score:

Notes:

The parcel does not overlap with a Conservation Area within an historic town. However, there is some intervisibility with the historic core of Warwick which lies to the east of the parcel.

Land Parcel

Purpose 5 - To assist in urban regeneration by encouraging the recycling of derelict and other urban land

Issue 5a - The need to incentivise development on derelict and other urban land within settlements

All parcels make an equally significant contribution (+4) to this purpose.

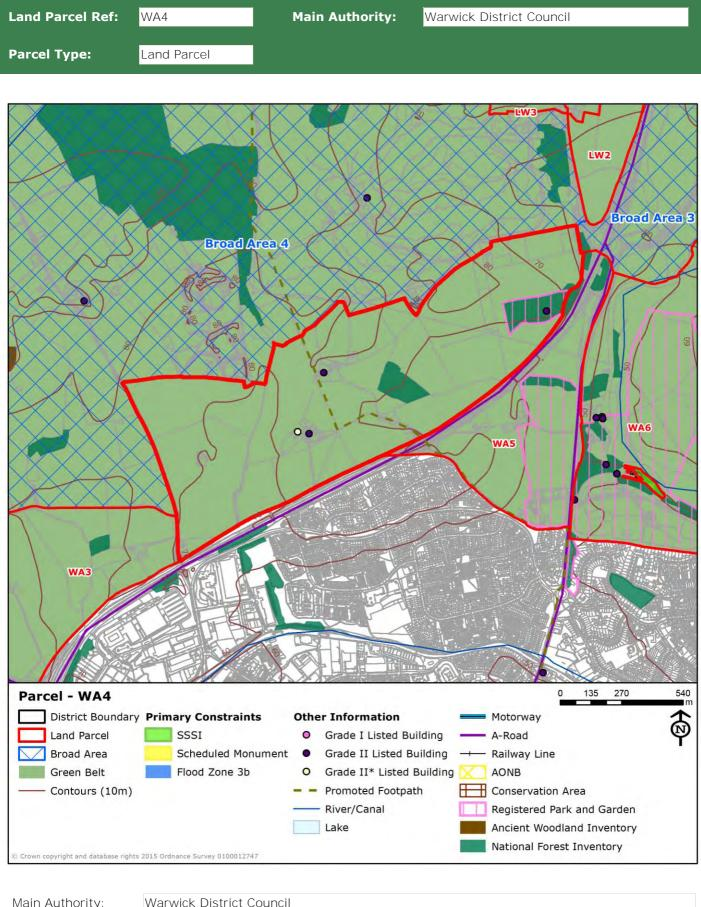
All Green Belt makes a strategic contribution to urban regeneration by restricting the land available for development and encouraging developers to seek out and recycle derelict / urban sites.

The Local Authorities involved in this review are covered by the Coventry and Warwickshire Housing Market Area (HMA). Defining the area as an HMA reflects the key functional linkages that operate between where people live and work and the household demand and preferences that define the area. As the whole Housing Market Area functions as one unit, this makes it difficult to accurately assess whether one individual parcel considered in isolation makes a more significant contribution than another to incentivising development on previously developed land. What can be said is that all parcels make an equally significant contribution to this purpose and are each given a score of 4.

| Land Parcel Ref: | WA3 | Main Authority: | Warwick District Council |
|------------------|-------------|-----------------|--------------------------|
| Parcel Type: | Land Parcel | | |

Score Summary

| Purpose 1 Score: | 3 /4 |
|------------------|--------|
| Purpose 2 Score: | 2 /4 |
| Purpose 3 Score: | 3 /4 |
| Purpose 4 Score: | 2 /4 |
| Purpose 5 Score: | 4 /4 |
| Total Score: | 14 /20 |



| Main Authority: | Warwick District Council |
|--------------------|--------------------------|
| | |
| Other Authorities: | N/A |
| | |

| Land Parcel Ref: | WA4 | Main Authority: | Warwick District Council | |
|------------------|-------------|-----------------|--------------------------|--|
| Parcel Type: | Land Parcel | | | |

Purpose 1 - To check the unrestricted sprawl of large built-up areas

Issue 1a - Ribbon development

Does the parcel play a role in preventing ribbon development and/or has the Green Belt within the parcel already been compromised by ribbon development? 0

Score:

Notes:

The southern border of the parcel adjacent to the urban edge of Warwick is lined by the A46 (Warwick By Pass). This dual carriage way inhibits the northward sprawling of Warwick into the parcel.

Issue 1b - Openness

Is the parcel free from development? Does the parcel have a sense of openness?

1

Notes:

The parcel contains a handful of developments made up of isolated dwellings and farms. The buildings associated with these developments compromise the openness of the Green belt within their immediate vicinity; however the majority of the Green Belt within the parcel is open and free from development.

| Land Parcel Ref: | WA4 | Main Authority: | Warwick District Council | |
|------------------|-------------|-----------------|--------------------------|--|
| Parcel Type: | Land Parcel | | | |
| | | | | |

Purpose 2 - To prevent neighbouring towns merging into one another

Issue 2a - Location of parcel and distance between neighbouring settlements

Is the parcel located within an existing settlement?

If no, what is the width of the gap between the settlements at the point that the parcel is intersected?

| Score: | 2 |
|--------|---|
|--------|---|

Notes:

Measured from the northernmost tip of Warwick at Woodloes Lane, the village of Leek Wooton lies roughly 2.3km to the north.

| Land Parcel Ref: | WA4 | Main Authority: | Warwick District Council | |
|------------------|-------------|-----------------|--------------------------|--|
| Parcel Type: | Land Parcel | | | |

Purpose 3 - To assist in the safeguarding of the countryside from encroachment

Issue 3a - Significance of existing urbanising influences

2

Does the parcel have the characteristics of countryside and/or connect to land with the characteristics of countryside?

Has the parcel already been affected by encroachment of urbanised built development?

Notes:

The parcel contains a handful of developments made up of isolated dwellings and farms. None of the developments serve to urbanise the countryside within and immediately beyond the parcel and are therefore not considered to be encroachment into the countryside. The majority of the Green Belt within the parcel is open and free from development.

Issue 3b - Significance of boundaries / features to contain development and prevent encroachment

Are there existing natural or man-made features / boundaries that would prevent encroachment in the long term? (These could be outside the parcel)

Score: 2

Notes:

The southern border of the parcel adjacent to the urban edge of Warwick is lined by the A46 (Warwick By Pass). This dual carriage way inhibits the northward sprawling of Warwick and therefore the encroachment of the countryside within the parcel. Development within the parcel would represent a significant breach of this defensible boundary and would constitute encroachment of the countryside within the parcel. There are no significant boundaries to the north and west of the parcel which would prevent encroachment of the wider countryside should the A46 be breached by development.

| Land Parcel Ref: | WA4 | Main Authority: | Warwick District Council | |
|------------------|-------------|-----------------|--------------------------|--|
| Parcel Type: | Land Parcel | | | |

Purpose 4 - To preserve the setting and special character of historic towns

Issue 4a - Parcel forms an historical and/or visual setting to the historic town

Is the parcel partially or wholly within or adjacent to a Conservation Area within an historic town? Does the parcel have good intervisibility with the historic core of an historic town? ore: 2

Score:

Notes:

The parcel does not overlap with a Conservation Area within an historic town. However, there is intervisibility with the historic core of Warwick to the south from the high ground in the north eastern corner of the parcel, close to Gaveston's Cross.

Land Parcel

Purpose 5 - To assist in urban regeneration by encouraging the recycling of derelict and other urban land

Issue 5a - The need to incentivise development on derelict and other urban land within settlements

All parcels make an equally significant contribution (+4) to this purpose.

All Green Belt makes a strategic contribution to urban regeneration by restricting the land available for development and encouraging developers to seek out and recycle derelict / urban sites.

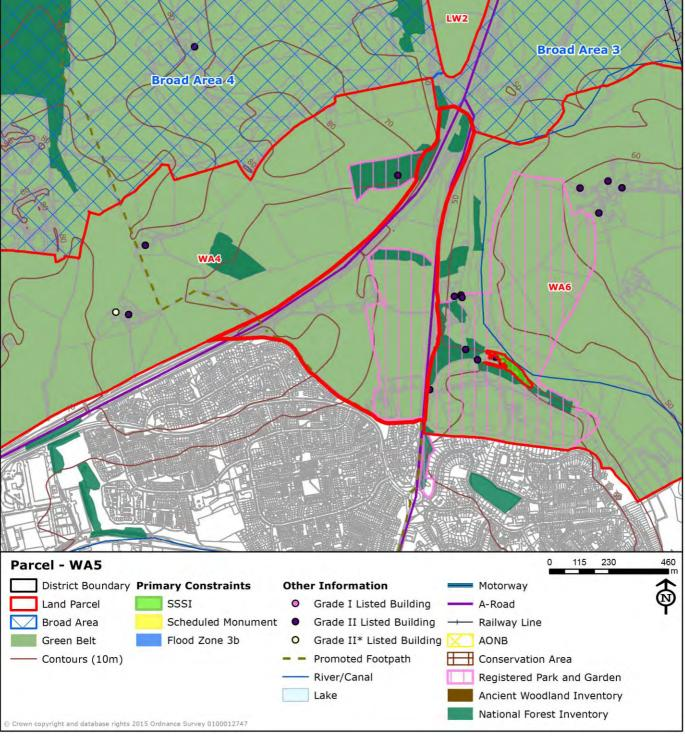
The Local Authorities involved in this review are covered by the Coventry and Warwickshire Housing Market Area (HMA). Defining the area as an HMA reflects the key functional linkages that operate between where people live and work and the household demand and preferences that define the area. As the whole Housing Market Area functions as one unit, this makes it difficult to accurately assess whether one individual parcel considered in isolation makes a more significant contribution than another to incentivising development on previously developed land. What can be said is that all parcels make an equally significant contribution to this purpose and are each given a score of 4.

| Land Parcel Ref: | WA4 | Main Authority: | Warwick District Council |
|------------------|-------------|-----------------|--------------------------|
| Parcel Type: | Land Parcel | | |

Score Summary

| Purpose 1 Score: | 1 /4 |
|------------------|--------|
| Purpose 2 Score: | 2 /4 |
| Purpose 3 Score: | 4 /4 |
| Purpose 4 Score: | 2 /4 |
| Purpose 5 Score: | 4 /4 |
| Total Score: | 13 /20 |





| Main Authority: | Warwick District Council |
|--------------------|--------------------------|
| Other Authorities: | N/A |

| Land Parcel Ref: | WA5 | Main Authority: | Warwick District Council | |
|------------------|-------------|-----------------|--------------------------|--|
| Parcel Type: | Land Parcel | | | |
| | | | | |

Purpose 1 - To check the unrestricted sprawl of large built-up areas

Issue 1a - Ribbon development

Does the parcel play a role in preventing ribbon development and/or has the Green Belt within the parcel already been compromised by ribbon development?

Score:

Notes:

The parcel helps to prevent ribbon development along Coventry Road towards Leek Wootton and Coventry to the North.

Issue 1b - Openness

Is the parcel free from development? Does the parcel have a sense of openness?

1

| Score: | |
|--------|--|
| | |

Notes:

The land parcel contains limited development: Four detached dwellings are scattered in the southern two thirds of the parcel. The parcel is relatively open. The south eastern corner of the site is a plant nursery and the centre of the site contains a farmhouse and associated agricultural buildings.

| Land Parcel Ref: | WA5 | Main Authority: | Warwick District Council | |
|------------------|-------------|-----------------|--------------------------|--|
| Parcel Type: | Land Parcel | | | |
| | | | | |

Purpose 2 - To prevent neighbouring towns merging into one another

Issue 2a - Location of parcel and distance between neighbouring settlements

Is the parcel located within an existing settlement?

If no, what is the width of the gap between the settlements at the point that the parcel is intersected?

| Score: | 2 |
|--------|---|
|--------|---|

Notes:

Measured along Coventry Road which connects with the A46 to the north of the parcel, Warwick lies roughly 1.8km to the south of Leek Wooton.

| Land Parcel Ref: | WA5 | Main Authority: | Warwick District Council | |
|------------------|-------------|-----------------|--------------------------|--|
| Parcel Type: | Land Parcel | | | |

Purpose 3 - To assist in the safeguarding of the countryside from encroachment

Issue 3a - Significance of existing urbanising influences

Does the parcel have the characteristics of countryside and/or connect to land with the characteristics of countryside?

Has the parcel already been affected by encroachment of urbanised built development?

| _ | |
|--------|--|
| Score: | |
| SCULE. | |

2

0

Notes:

Land within the parcel has the characteristics of countryside. The land parcel contains four detached dwellings which are scattered in the southern two thirds of the parcel. The site is relatively open. The south eastern corner of the site is a plant nursery and the centre of the site contains a farmhouse and associated agricultural buildings. None of the development in the parcel is considered urbanising development in the countryside.

Issue 3b - Significance of boundaries / features to contain development and prevent encroachment

Are there existing natural or man-made features / boundaries that would prevent encroachment in the long term? (These could be outside the parcel)

| Score: | |
|--------|--|
| | |

Notes:

The A46 Warwick Bypass runs along the northern boundary of the site. The River Avon flows less than 200m from the eastern boundary of the site.

| Land Parcel Ref: | WA5 | Main Authority: | Warwick District Council | |
|------------------|-------------|-----------------|--------------------------|--|
| Parcel Type: | Land Parcel | | | |

Purpose 4 - To preserve the setting and special character of historic towns

Issue 4a - Parcel forms an historical and/or visual setting to the historic town

Is the parcel partially or wholly within or adjacent to a Conservation Area within an historic town? Does the parcel have good intervisibility with the historic core of an historic town? ore: 0

Score:

Notes:

The parcel does not overlap with a Conservation Area within an historic town. In addition, there is no intervisibility between the historic core of a historic town and the parcel.

Land Parcel

Purpose 5 - To assist in urban regeneration by encouraging the recycling of derelict and other urban land

Issue 5a - The need to incentivise development on derelict and other urban land within settlements

All parcels make an equally significant contribution (+4) to this purpose.

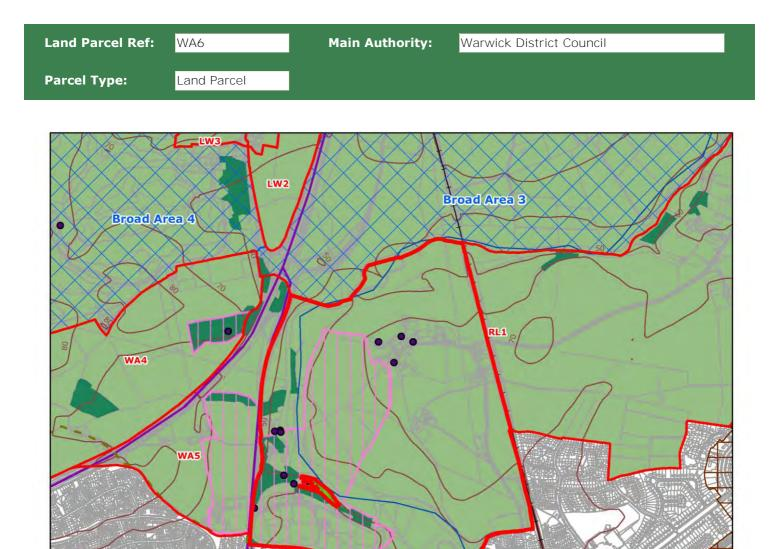
All Green Belt makes a strategic contribution to urban regeneration by restricting the land available for development and encouraging developers to seek out and recycle derelict / urban sites.

The Local Authorities involved in this review are covered by the Coventry and Warwickshire Housing Market Area (HMA). Defining the area as an HMA reflects the key functional linkages that operate between where people live and work and the household demand and preferences that define the area. As the whole Housing Market Area functions as one unit, this makes it difficult to accurately assess whether one individual parcel considered in isolation makes a more significant contribution than another to incentivising development on previously developed land. What can be said is that all parcels make an equally significant contribution to this purpose and are each given a score of 4.

| Land Parcel Ref: | WA5 | Main Authority: | Warwick District Council |
|------------------|-------------|-----------------|--------------------------|
| Parcel Type: | Land Parcel | | |

Score Summary

| Purpose 1 Score: | 2 /4 |
|------------------|--------|
| Purpose 2 Score: | 2 /4 |
| Purpose 3 Score: | 2 /4 |
| Purpose 4 Score: | 0 /4 |
| Purpose 5 Score: | 4 /4 |
| Total Score: | 10 /20 |



| arcel - WA6 | | | | | 0 | 140 | 280 | |
|---------------------|--------------------|------|---------------------------|---|-----------------|---------|--------|---|
| District Boundary P | rimary Constraints | Othe | r Information | - | Motorway | | | - |
| Land Parcel | SSSI | 0 | Grade I Listed Building | - | A-Road | | | (|
| 🗾 Broad Area 🛛 | Scheduled Monument | • | Grade II Listed Building | | Railway Line | | | |
| Green Belt | Flood Zone 3b | 0 | Grade II* Listed Building | X | AONB | | | |
| — Contours (10m) | | | Promoted Footpath | H | Conservation A | rea | | |
| | | - | River/Canal | | Registered Parl | k and G | Garden | |
| | | | Lake | | Ancient Woodla | nd Inv | entory | |
| | | | | | National Forest | Inven | tory | |

| Main Authority: | Warwick District Council |
|--------------------|--------------------------|
| | |
| Other Authorities: | N/A |
| | |

| Land Parcel Ref: | WA6 | Main Authority: | Warwick District Council | |
|------------------|-------------|-----------------|--------------------------|--|
| Parcel Type: | Land Parcel | | | |

Purpose 1 - To check the unrestricted sprawl of large built-up areas

Issue 1a - Ribbon development

Does the parcel play a role in preventing ribbon development and/or has the Green Belt within the parcel already been compromised by ribbon development? 2

Score:

Notes:

The parcel plays a role in preventing ribbon development along Coventry Road at the western edge of the parcel and Old Milverton Road near the eastern edge of the parcel.

Issue 1b - Openness

Is the parcel free from development? Does the parcel have a sense of openness?

1

Notes:

The small village of Old Milverton sits in the northern half of the parcel. The buildings associated with the village compromise the openness of the Green Belt within its immediate vicinity. In addition a farm sits in the centre of the parcel and the Guy Cliffe Registered Park and Garden including the listed large ruin of the Guy's Cliffe House and the Chapel of St Mary Magdalene sit in the eastern half of the parcel. However, the majority of the parcel is still open and free from development.

| Land Parcel Ref: | WA6 | Main Authority: | Warwick District Council | |
|------------------|-------------|-----------------|--------------------------|--|
| Parcel Type: | Land Parcel | | | |

Purpose 2 - To prevent neighbouring towns merging into one another

Issue 2a - Location of parcel and distance between neighbouring settlements

Is the parcel located within an existing settlement?

If no, what is the width of the gap between the settlements at the point that the parcel is intersected?

| Score: | 4 | |
|--------|---|--|

Notes:

The parcel prevents Warwick adjacent to the southern edge of the parcel from merging with the small village of Old Milverton in the northern half of the parcel. The distance between the two settlements is less than 1km in the eastern half of the parcel.

| Land Parcel Ref: | WA6 | Main Authority: | Warwick District Council | |
|------------------|-------------|-----------------|--------------------------|--|
| Parcel Type: | Land Parcel | | | |

Purpose 3 - To assist in the safeguarding of the countryside from encroachment

Issue 3a - Significance of existing urbanising influences

Does the parcel have the characteristics of countryside and/or connect to land with the characteristics of countryside?

Has the parcel already been affected by encroachment of urbanised built development?

| - | |
|--------|--|
| Score: | |
| Score. | |

2

1

Notes:

The small village of Milverton sits in the northern half of the parcel. The buildings associated with the village compromise the openness of the Green Belt within its immediate vicinity but are not considered to be urbanising influences given that they are consistent with the rural character of the surrounding countryside. Furthermore, while the farm in the centre of the parcel and the listed large ruin of the Guy's Cliffe House and the Chapel of St Mary Magdalene compromise the openness of the Green Belt they do not urbanise the countryside.

Issue 3b - Significance of boundaries / features to contain development and prevent encroachment

Are there existing natural or man-made features / boundaries that would prevent encroachment in the long term? (These could be outside the parcel)

Notes:

The River Avon meanders through the parcel preventing encroachment of the countryside immediately to the west and north of the parcel. Encroachment of the countryside to the west is inhibited by the railway line which runs along its eastern edge. However, the railway runs perpendicularly to the urban edge of Learnington and does little to prevent encroachment of the countryside within the parcel up to the edge of the River Avon. At this eastern edge, the River Avon is a significant distance from the urban edge of Learnington meaning that it plays no role in protecting the countryside within the parcel from encroachment. Therefore, both boundaries are considered to be less significant.

| Land Parcel Ref: | WA6 | Main Authority: | Warwick District Council | |
|------------------|-------------|-----------------|--------------------------|--|
| Parcel Type: | Land Parcel | | | |

Purpose 4 - To preserve the setting and special character of historic towns

Issue 4a - Parcel forms an historical and/or visual setting to the historic town

Is the parcel partially or wholly within or adjacent to a Conservation Area within an historic town? Does the parcel have good intervisibility with the historic core of an historic town? ore: 0

Score:

Notes:

The parcel does not overlap with a Conservation Area within an historic town. However, there is good intervisibility with the historic core of Learnington Spa which lies to the south east.

Land Parcel

Purpose 5 - To assist in urban regeneration by encouraging the recycling of derelict and other urban land

Issue 5a - The need to incentivise development on derelict and other urban land within settlements

All parcels make an equally significant contribution (+4) to this purpose.

All Green Belt makes a strategic contribution to urban regeneration by restricting the land available for development and encouraging developers to seek out and recycle derelict / urban sites.

The Local Authorities involved in this review are covered by the Coventry and Warwickshire Housing Market Area (HMA). Defining the area as an HMA reflects the key functional linkages that operate between where people live and work and the household demand and preferences that define the area. As the whole Housing Market Area functions as one unit, this makes it difficult to accurately assess whether one individual parcel considered in isolation makes a more significant contribution than another to incentivising development on previously developed land. What can be said is that all parcels make an equally significant contribution to this purpose and are each given a score of 4.

| Land Parcel Ref: | WA6 | Main Authority: | Warwick District Council |
|------------------|-------------|-----------------|--------------------------|
| Parcel Type: | Land Parcel | | |

Score Summary

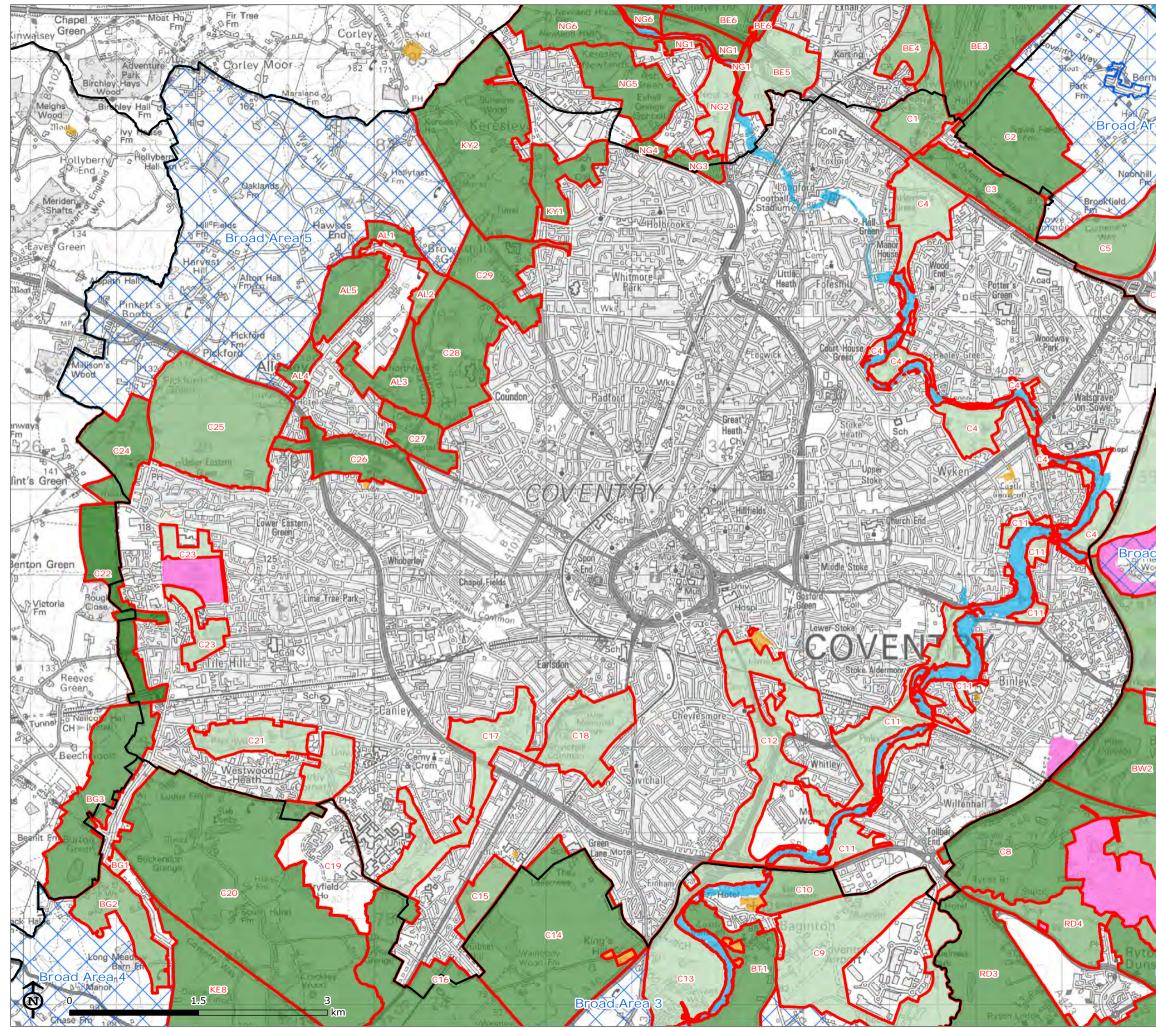
| Purpose 1 Score: | 3 /4 |
|------------------|--------|
| Purpose 2 Score: | 4 /4 |
| Purpose 3 Score: | 3 /4 |
| Purpose 4 Score: | 0 /4 |
| Purpose 5 Score: | 4 /4 |
| Total Score: | 14 /20 |

Appendix 2

Maps illustrating scores against individual purposes

While the aggregation of scores across all the purposes is a practical way of understanding the overall and relative contribution of the Green Belt, the NPPF does not require all the purposes of Green Belt to be met simultaneously. Indeed, even if only one purpose is met, a parcel of land could make a significant contribution to the Green Belt. This appendix attempts to illustrate the contribution that certain parcels are making to individual Green Belt purposes, contributions which can be lost when scores against all five purposes are aggregated. All parcels score 4 for purpose 5.

Purpose 1 – Parcels' relative contribution to helping to check the unrestricted sprawl of large built-up areas



© Crown copyright and database rights 2015 Ordnance Survey 100014723. © Environment Agency copyright and database rights 2015. © Natural England copyright 2015. Contains Ordnance Survey data © Crown copyright and database right 2015 Contains, or is based upon, English Heritage's National Heritage List for England data © English Heritage.

CB:Green_C EB:Green_C LUCLON 6252-01_021_Purpose1_All 25/06/2015

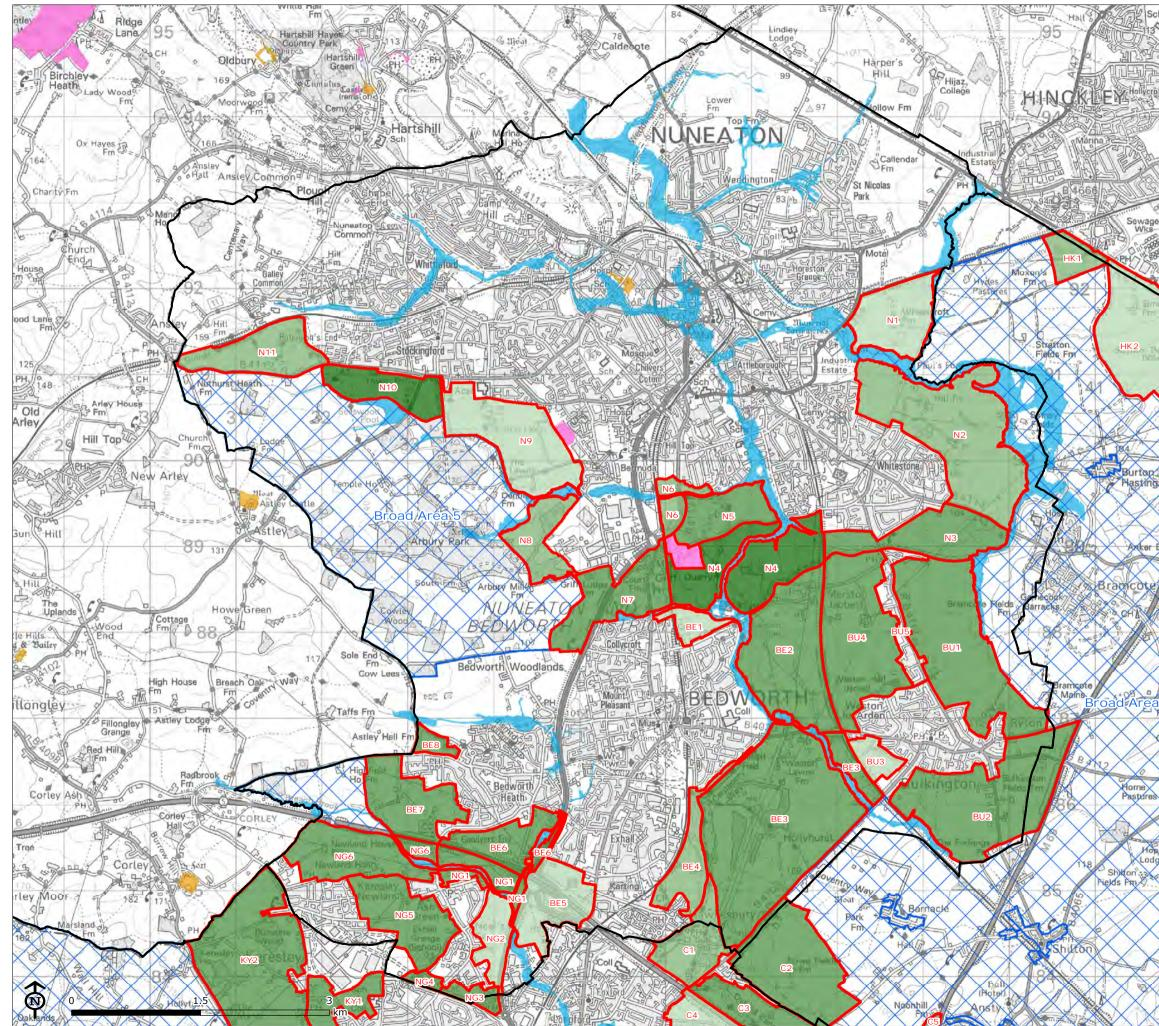
Coventry Parcels' Performance Against Green Belt Purpose 1 - To Check the Unrestricted Sprawl of Large Built-up Areas



Map Scale @ A3: 1:44,000



Source: Natural England, English Heritage, Environment Agency



© Crown copyright and database rights 2015 Ordnance Survey 100014723. © Environment Agency copyright and database rights 2015. © Natural England copyright 2015. Contains Ordnance Survey data © Crown copyright and database right 2015 Contains, or is based upon, English Heritage's National Heritage List for England data © English Heritage.

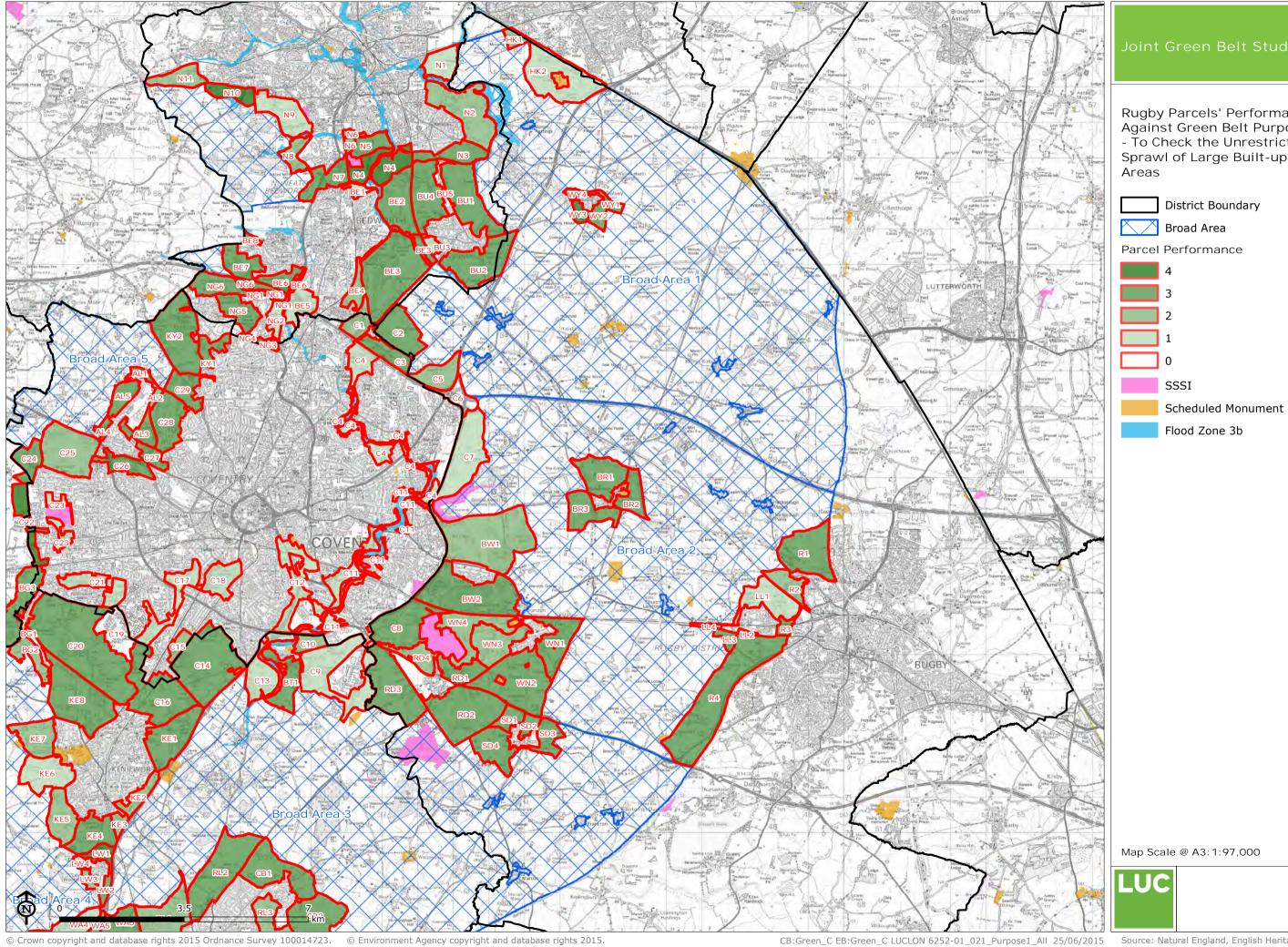
CB:Green_C EB:Green_C LUCLON 6252-01_021_Purpose1_All 25/06/2015

Nuneaton and Bedworth Parcels' Performance Against Green Belt Purpose 1 - To Check the Unrestricted Sprawl of Large Built-up Areas District Boundary Broad Area Parcel Performance 0 SSSI Scheduled Monument Flood Zone 3b Hopsto Map Scale @ A3: 1:44,000 Hops LUC Old

Hop

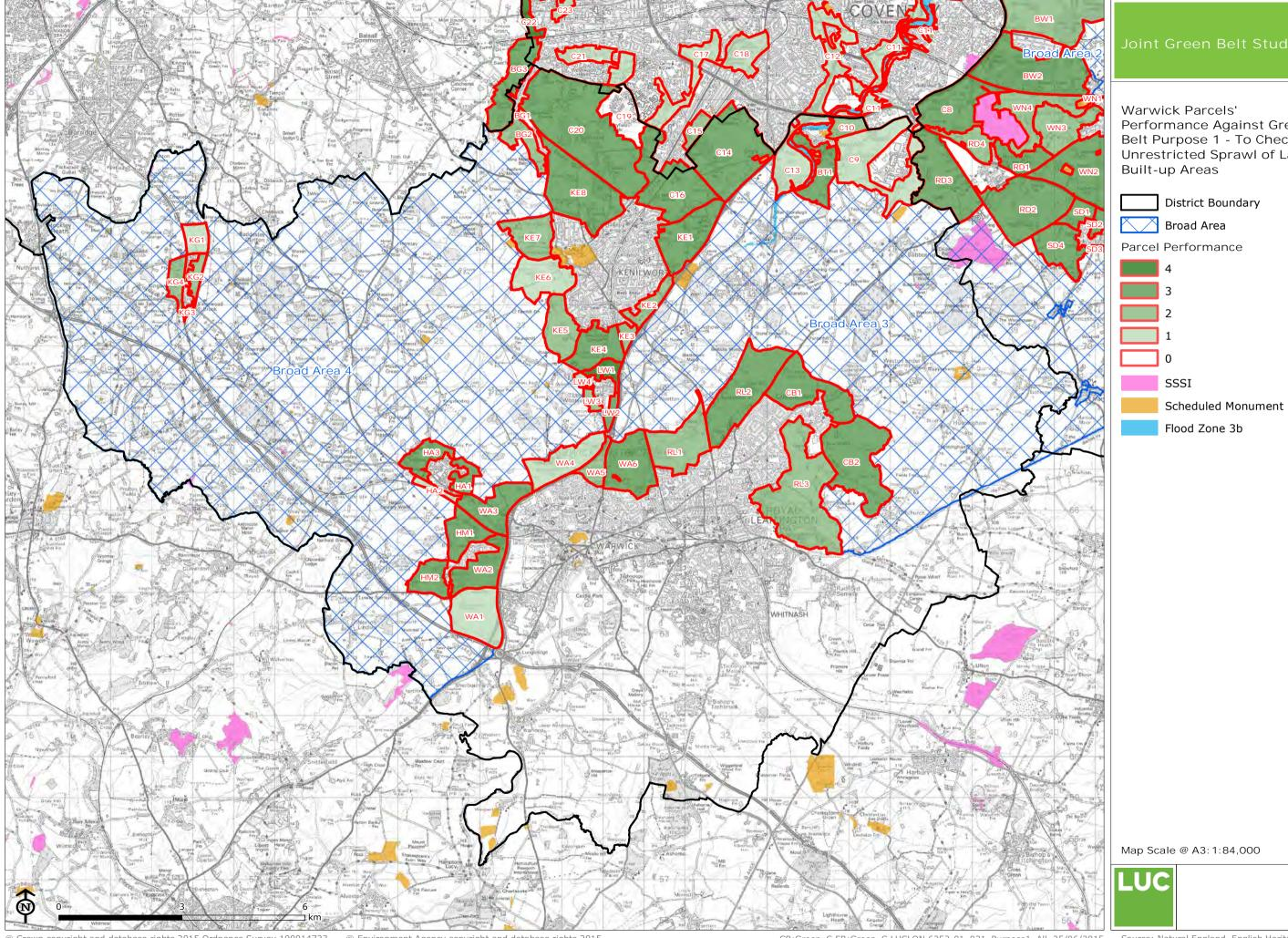
BL DE

Source: Natural England, English Heritage, Environment Agency



© Crown copyright and database rights 2015 Ordnance Survey 100014723. © Environment Agency copyright and database rights 2015. © Natural England copyright 2015. Contains Ordnance Survey data © Crown copyright and database right 2015 Contains, or is based upon, English Heritage's National Heritage List for England data © English Heritage.

Rugby Parcels' Performance Against Green Belt Purpose 1 - To Check the Unrestricted Sprawl of Large Built-up



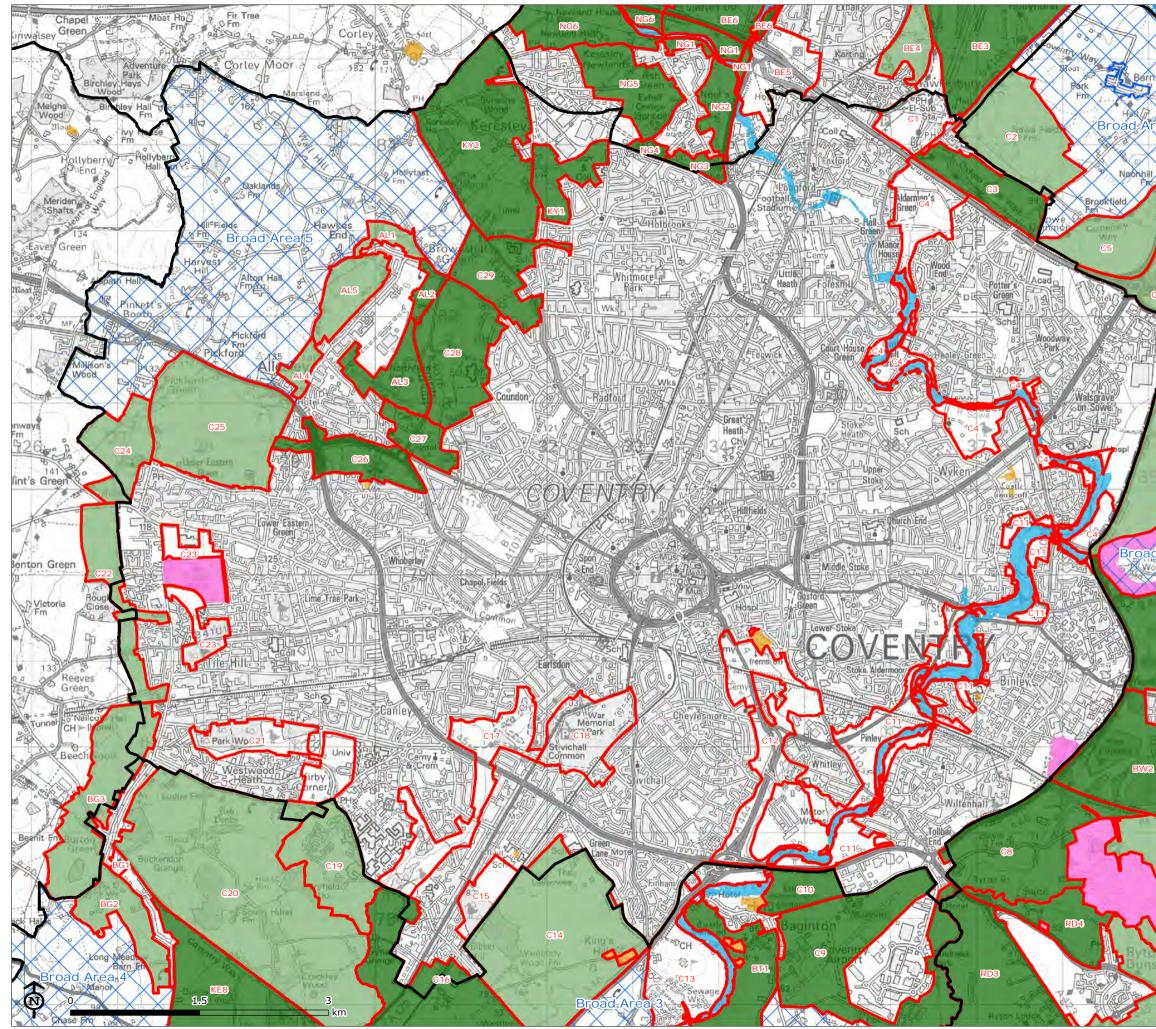
© Crown copyright and database rights 2015 Ordnance Survey 100014723. © Environment Agency copyright and database rights 2015. © Natural England copyright 2015. Contains Ordnance Survey data © Crown copyright and database right 2015 Contains, or is based upon, English Heritage's National Heritage List for England data © English Heritage.

CB:Green_C EB:Green_C LUCLON 6252-01_021_Purpose1_All 25/06/2015

Performance Against Green Belt Purpose 1 - To Check the Unrestricted Sprawl of Large

Source: Natural England, English Heritage, Environment Agency

Purpose 2 – Parcels' relative contribution to preventing neighbouring towns merging into one another



CB:Green_C EB:Green_C LUCLON 6252-01_022_Purpose2_All 25/06/2015

Coventry Parcels' Performance Against Green Belt Purpose 2 - To Prevent Neighbouring Towns Merging Into One Another District Boundary Broad Area Parcel Performance 2 0

SSSI

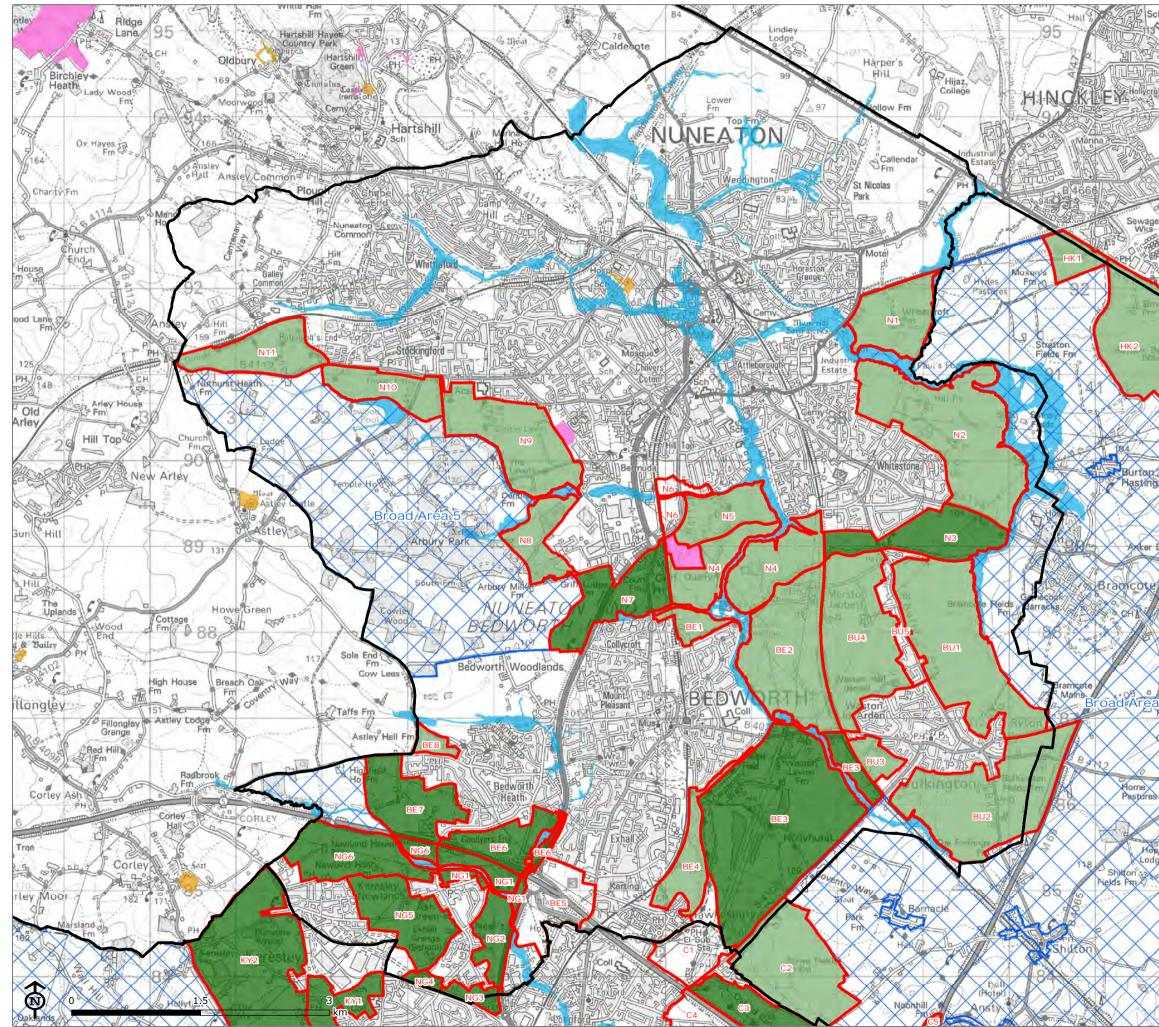
Scheduled Monument

Flood Zone 3b

Map Scale @ A3: 1:44,000



BW1



CB:Green_C EB:Green_C LUCLON 6252-01_022_Purpose2_All 25/06/2015

Nuneaton and Bedworth Parcels' Performance Against Green Belt Purpose 2 - To Prevent Neighbouring Towns Merging Into One Another



District Boundary



Broad Area



0

SSSI

Scheduled Monument

Flood Zone 3b

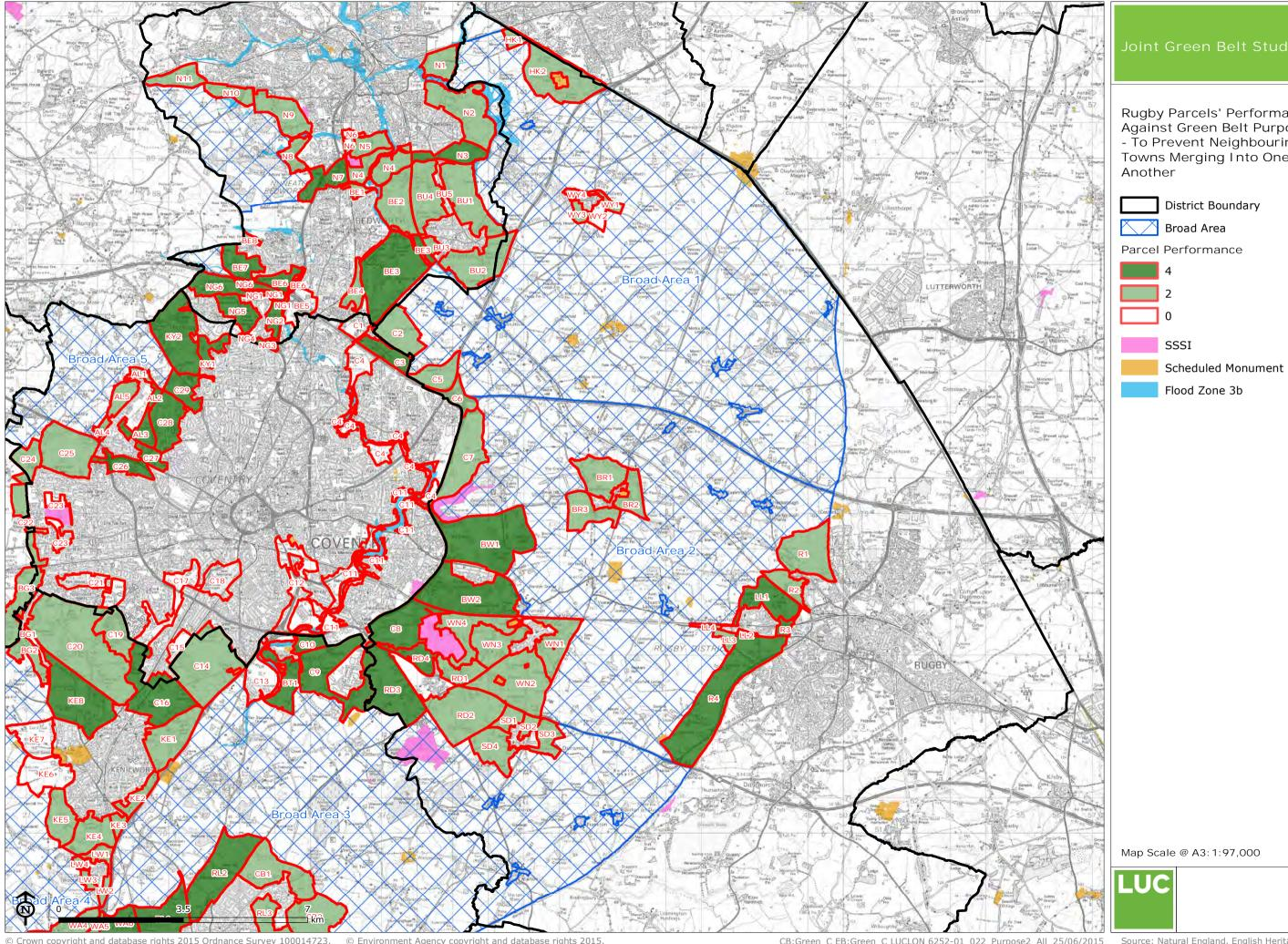
Map Scale @ A3: 1:44,000



Hopsto

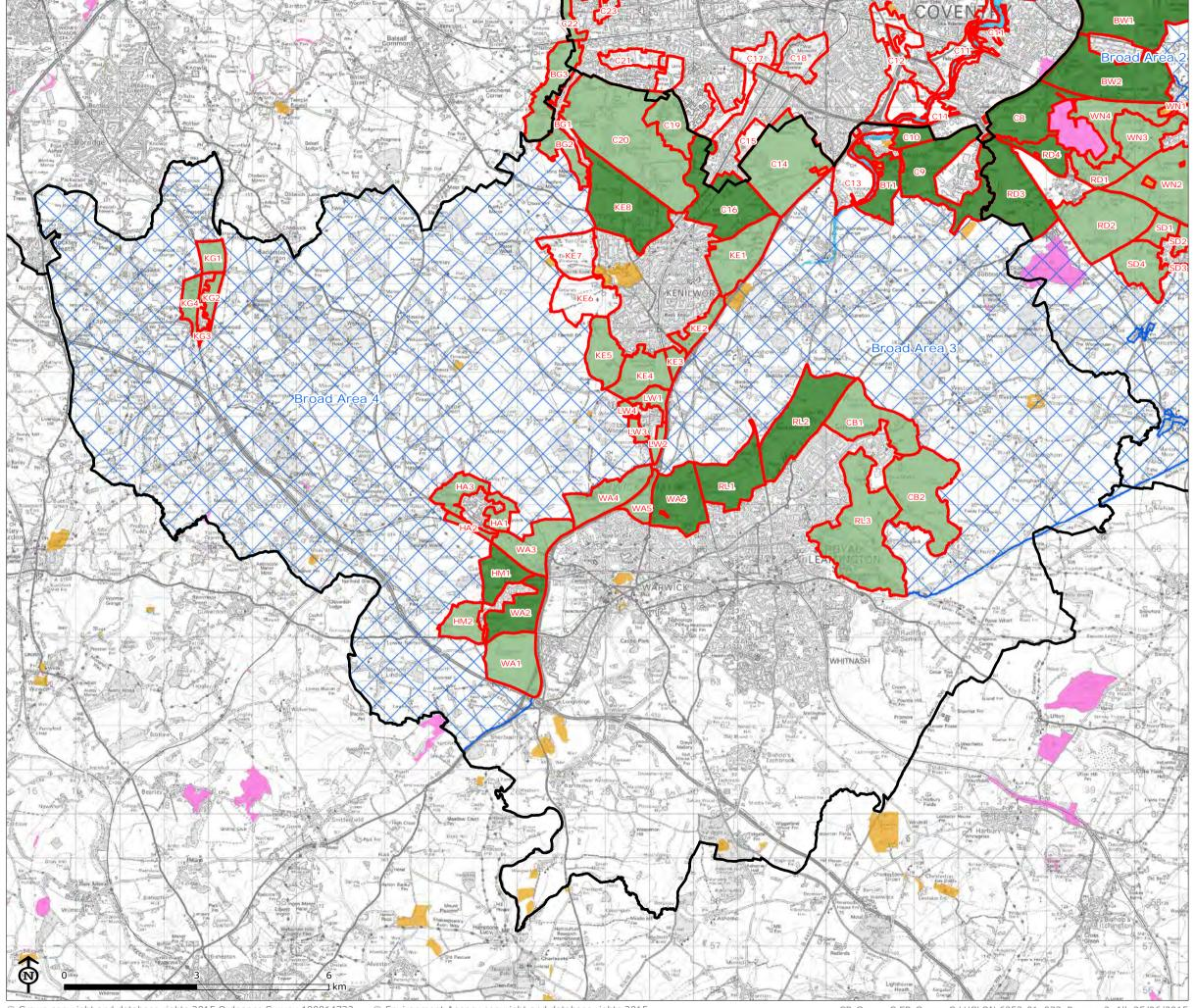
Hops

Hop Old



CB:Green_C EB:Green_C LUCLON 6252-01_022_Purpose2_All 25/06/2015

Rugby Parcels' Performance Against Green Belt Purpose 2 - To Prevent Neighbouring Towns Merging Into One



CB:Green_C EB:Green_C LUCLON 6252-01_022_Purpose2_All 25/06/2015

Warwick Parcels' Performance Against Green Belt Purpose 2 - To Prevent Neighbouring Towns Merging Into One Another



District Boundary Broad Area

Parcel Performance



2

SSSI

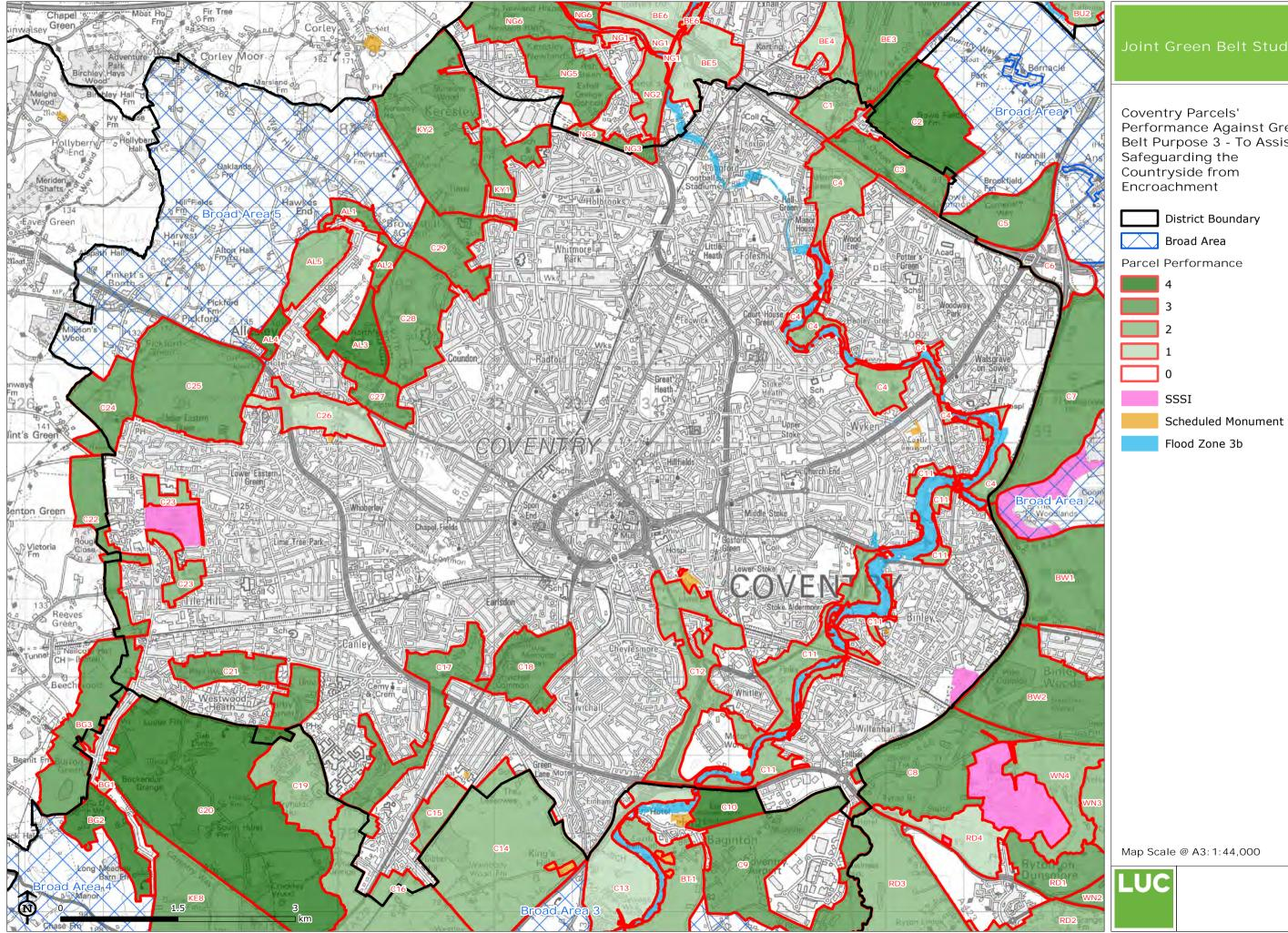
Scheduled Monument

Flood Zone 3b

Map Scale @ A3: 1:84,000

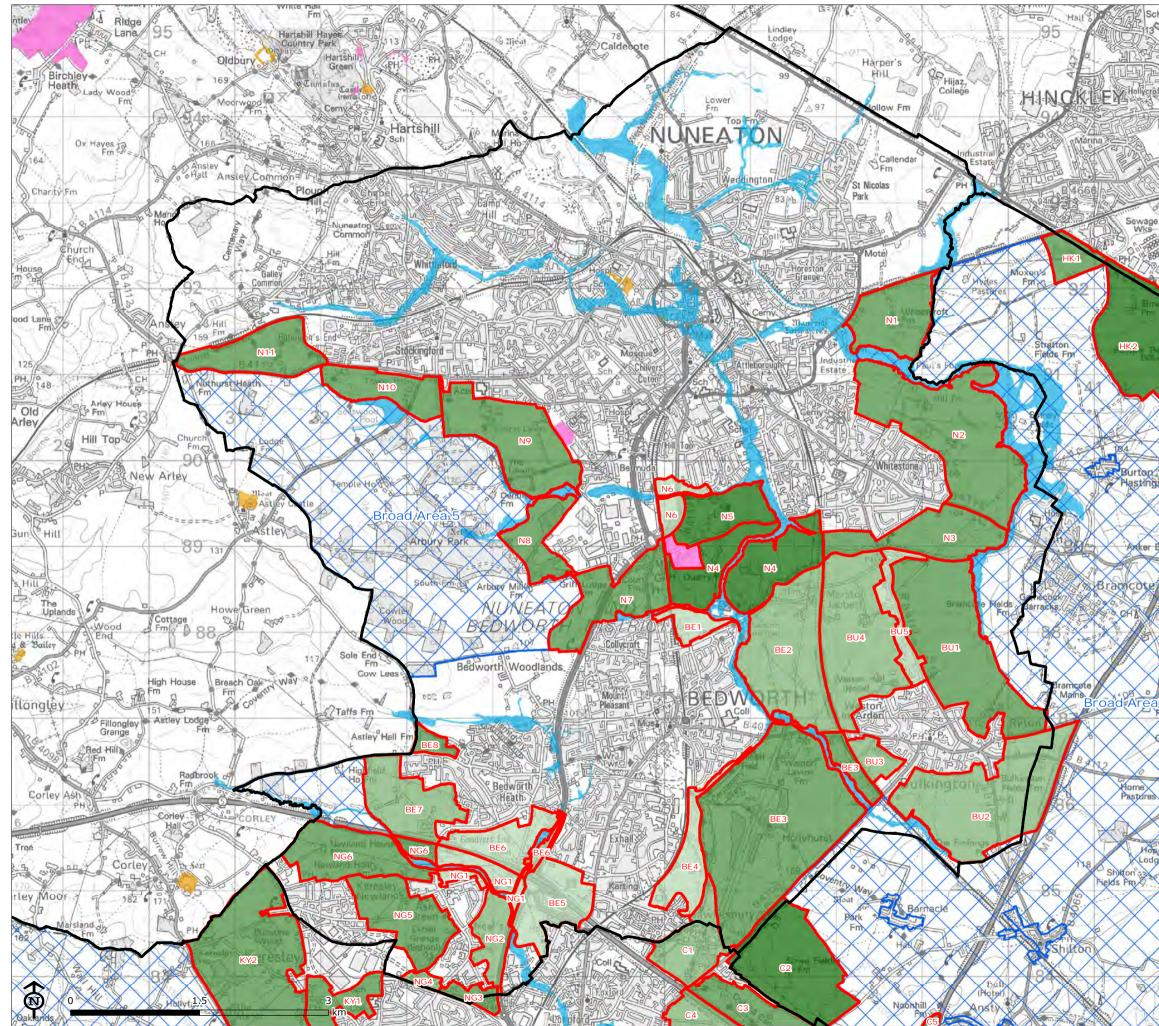


Purpose 3 – Parcels' relative contribution to assisting in safeguarding the countryside from encroachment



CB:Green_C EB:Green_C LUCLON 6252-01_023_Purpose3_All 25/06/2015

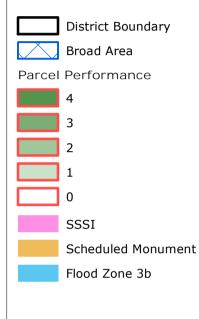
Coventry Parcels' Performance Against Green Belt Purpose 3 - To Assist in



CB:Green_C EB:Green_C LUCLON 6252-01_023_Purpose3_All 25/06/2015



Nuneaton and Bedworth Parcels' Performance Against Green Belt Purpose 3 - To Assist in Safeguarding the Countryside from Encroachment



ROS

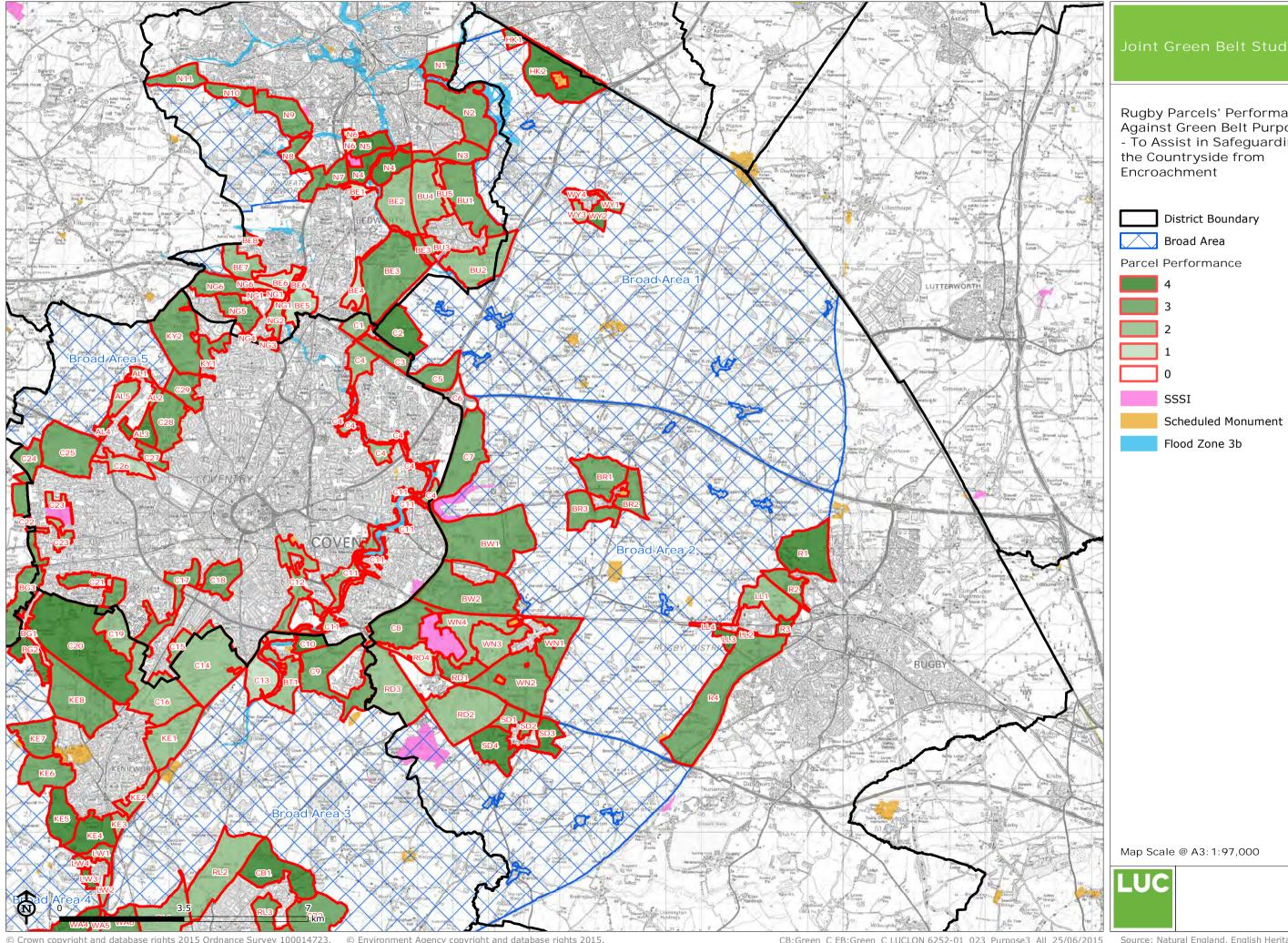
Map Scale @ A3: 1:44,000



Hopsto

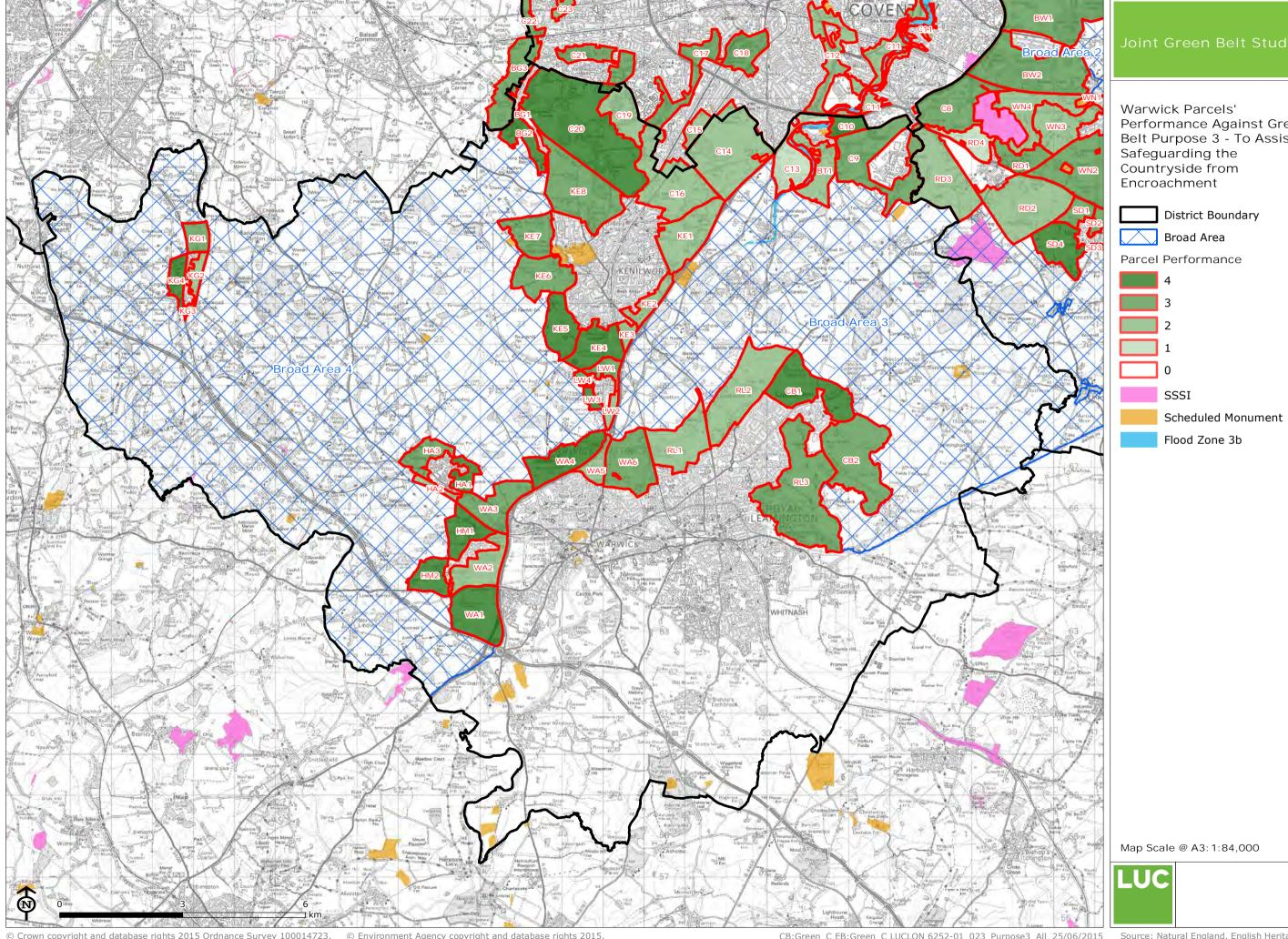
Hops

Hop Old



CB:Green_C EB:Green_C LUCLON 6252-01_023_Purpose3_All 25/06/2015

Rugby Parcels' Performance Against Green Belt Purpose 3 - To Assist in Safeguarding the Countryside from

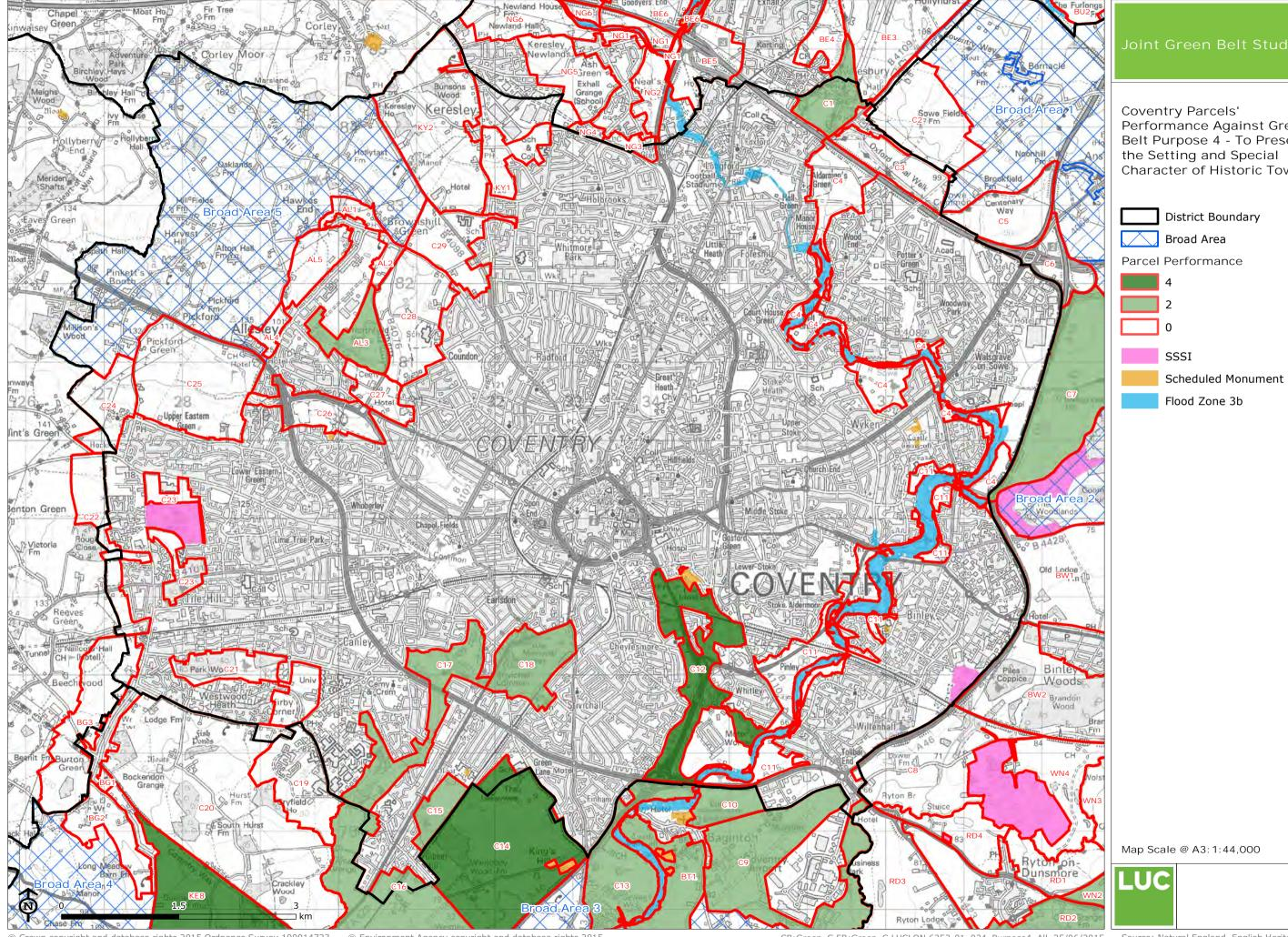


© Crown copyright and database rights 2015 Ordnance Survey 100014723. © Environment Agency copyright and database rights 2015. © Natural England copyright 2015. Contains Ordnance Survey data © Crown copyright and database right 2015 Contains, or is based upon, English Heritage's National Heritage List for England data © English Heritage.

CB:Green_C EB:Green_C LUCLON 6252-01_023_Purpose3_All 25/06/2015

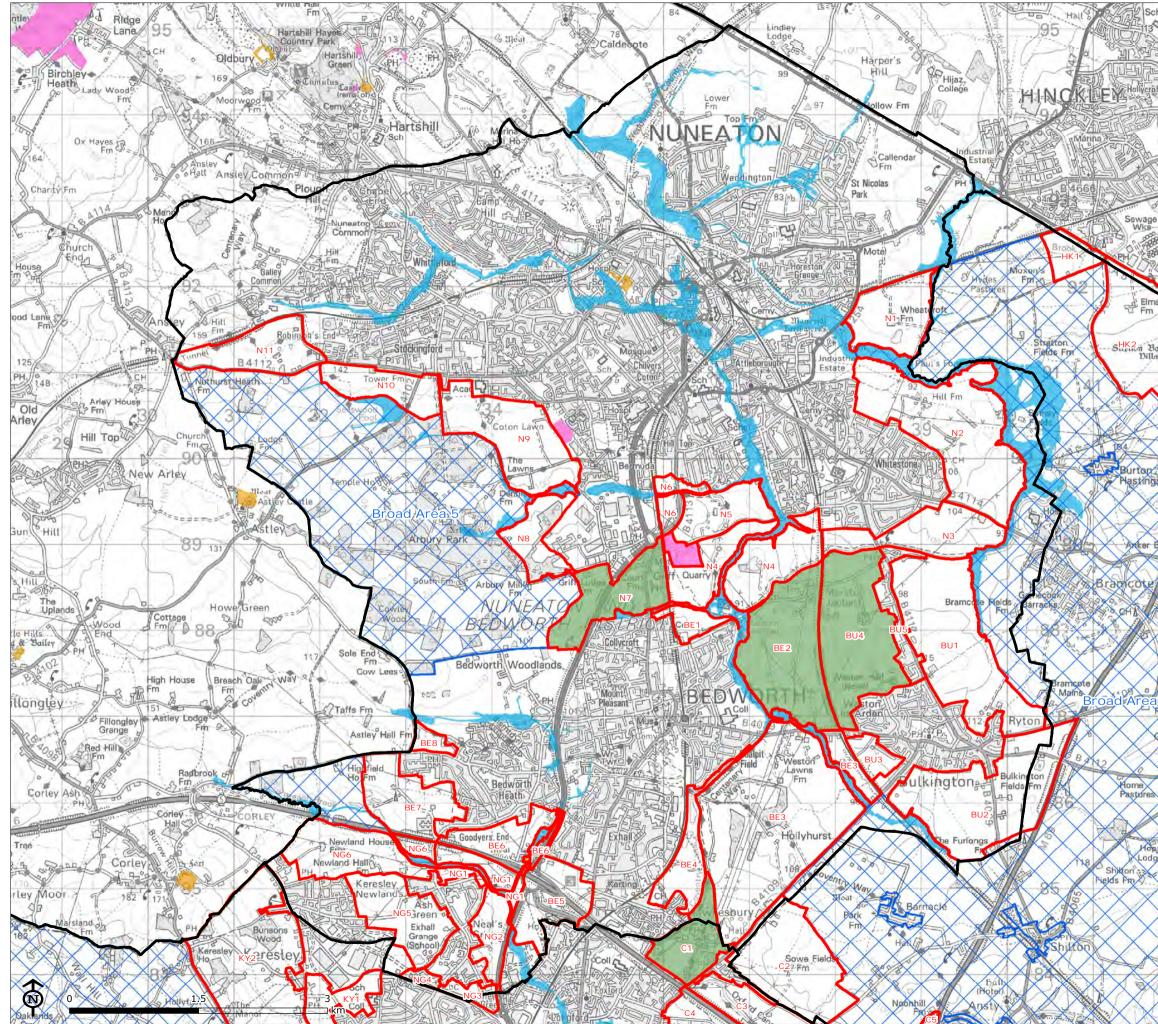
Performance Against Green Belt Purpose 3 - To Assist in Safeguarding the Countryside from

Purpose 4 – Parcels relative contribution to preserving the setting and special character of historic towns




CB:Green_C EB:Green_C LUCLON 6252-01_024_Purpose4_All 25/06/2015

Performance Against Green Belt Purpose 4 - To Preserve the Setting and Special Character of Historic Towns



CB:Green_C EB:Green_C LUCLON 6252-01_024_Purpose4_All 25/06/2015

Nuneaton and Bedworth Parcels' Performance Against Green Belt Purpose 4 - To Preserve the Setting and Special Character of Historic Towns



BERS

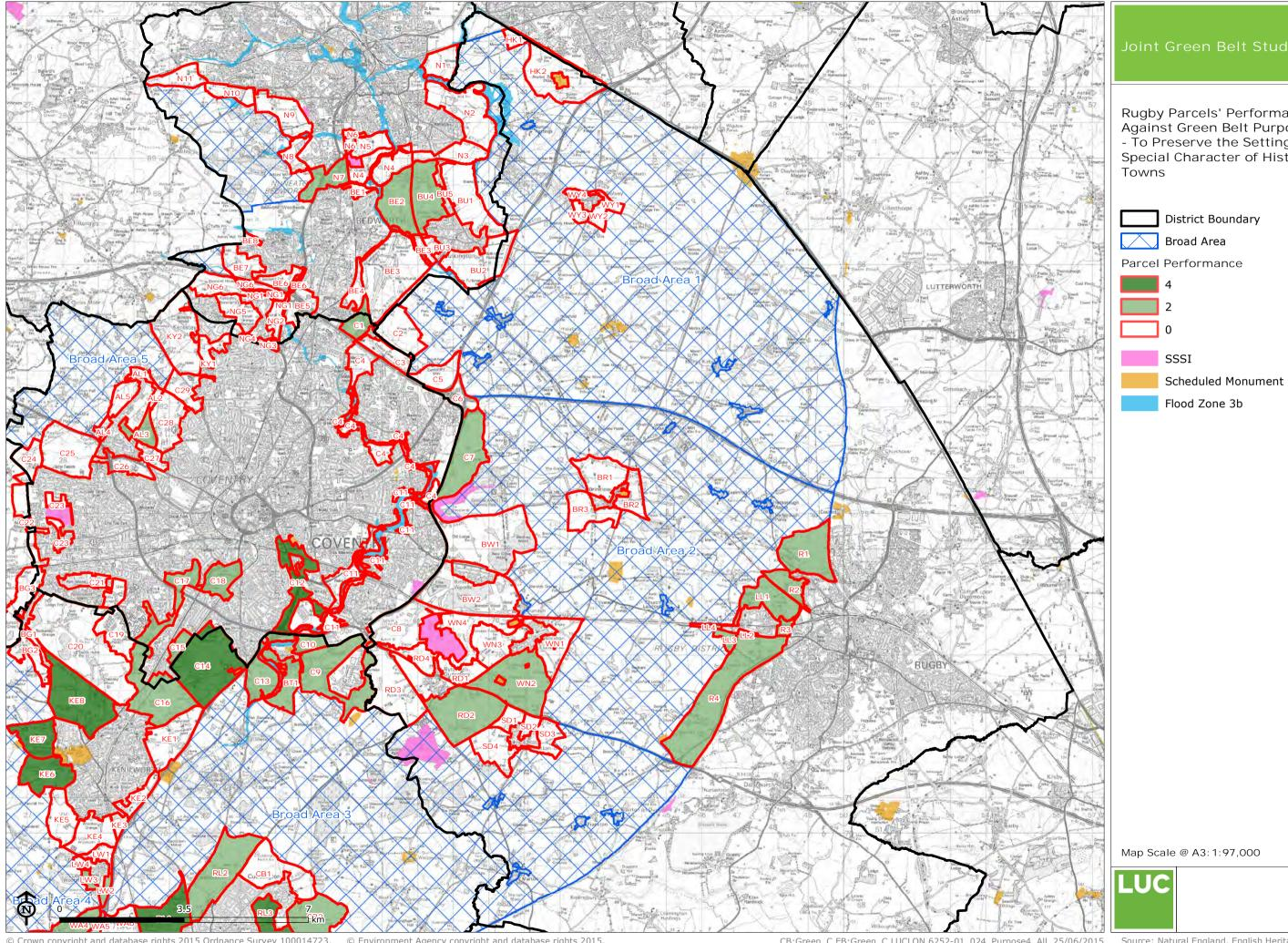
Map Scale @ A3: 1:44,000



Hopsto

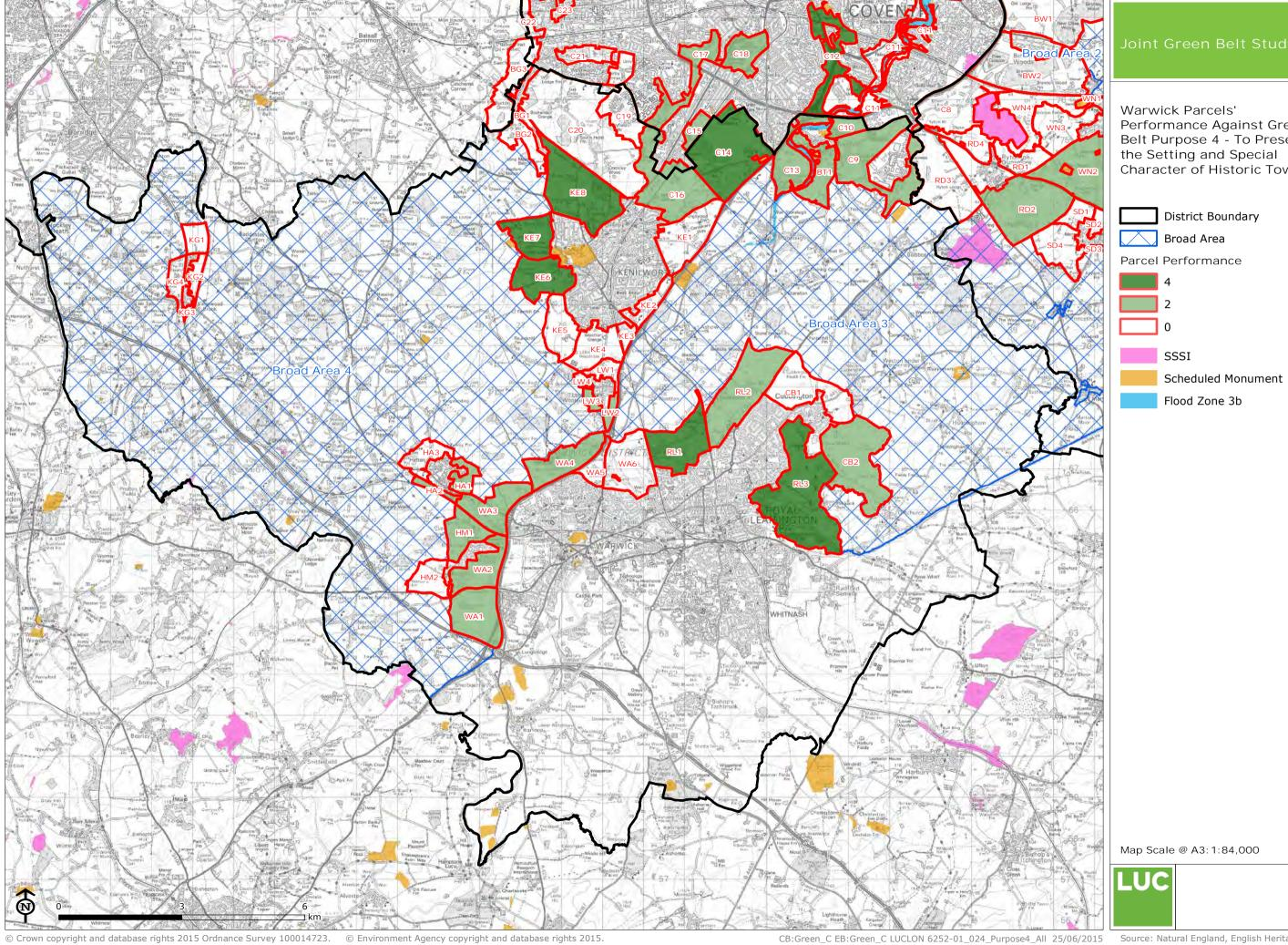
Hops

Hop ald



CB:Green_C EB:Green_C LUCLON 6252-01_024_Purpose4_All 25/06/2015

Rugby Parcels' Performance Against Green Belt Purpose 4 - To Preserve the Setting and Special Character of Historic



© Crown copyright and database rights 2015 Ordnance Survey 100014723. © Environment Agency copyright and database rights 2015. © Natural England copyright 2015. Contains Ordnance Survey data © Crown copyright and database right 2015 Contains, or is based upon, English Heritage's National Heritage List for England data © English Heritage.

Performance Against Green Belt Purpose 4 - To Preserve the Setting and Special Character of Historic Towns

Appendix 3 Method Statement Consultation

The following Local Authorities were consulted on the method for the Joint Green Belt Review:

- Derbyshire County Council
- Leicestershire County Council
- Staffordshire County Council
- Warwickshire County Council
- West Northamptonshire Joint Planning Unit
- Birmingham City Council
- Blaby District Council
- Bromsgrove District Council
- Cherwell District Council
- Cotswolds District Council
- Daventry District Council
- Harborough District Council
- Hinckley and Bosworth Borough Council
- Lichfield District Council
- North West Leicestershire District Council
- Redditch Borough Council
- Solihull Metropolitan Borough Council
- South Derbyshire District Council
- South Northamptonshire District Council
- Tamworth Borough Council
- West Oxfordshire District Council
- Wychavon District Council

| Respondent | Section | Comment | Response to comments |
|---|--|---|--|
| | | | |
| West Northampton shire Joint Planning Unit | General | I confirm that the West Northamptonshire Joint Planning Unit is content with the proposed methodology of the Green Belt Review and we have no further detailed comments on the Method Statement. | Noted. |
| Birmingham City Council | Table 1.1 – Green Belt review criteria | The Green Belt review criteria 1.b and 3.a are identical, as are criteria 2.b and 3.a, which would result in double counting of scores. | Criteria 1b and 3a are similar but this is because Green Belt purposes 1 and 3 are similar. However, there are differences: Criterion 1b assesses the degree openness of the Green Belt within a parcel. All built development within a parcel can compromise openness. Criterion 3a assesses the encroachment of the countryside, i.e. the intrusion or gradual advance of buildings and urbanising influences beyond an accepted or established urban edge. Built development which effects openness does not necessary have an urbanising influence on the countryside and therefore may not be considered encroachment, e.g. agricultural or forestry related development or isolated dwellings and historic schools/churches can contribute to the countryside's rural character. |
| | | | Before acknowledging the presence of urbanising influences in the assessment of purpose 3 an additional question has been added to criterion 3a to determine whether parcels contain land with the characteristics of countryside and/or are connected to land with the characteristics of countryside. By asking this question first, we can determine whether there is any countryside to be encroached upon before we |

The table below outlines the consultation responses received in relation to Joint Green Belt Review Method Statement and Steering Group's responses.

| Respondent | Section | Comment | Response to comments |
|------------|--|--|---|
| | | | |
| | | | identify any urbanising influences. A definition of countryside has been added to the assessment method notes: 'Countryside is land/scenery which is rural in character, i.e. a relatively open natural, semi-natural or farmed landscape.' |
| | | | An additional question has been added to the assessment of criterion 2a. The question asks whether a parcel of land being assessed is within an existing settlement as opposed to being on its fringe. Parcels considered to be within an existing settlement automatically score 0 against criterion 1a based on the agreed assumption that these pockets of Green Belt within settlements do no play a role in preventing merging with neighbouring settlements. |
| | | | Finally, in a bid to simplify the assessment of Purpose 2, criterion 2b was deleted. Criterion 2b considered the role of 'significant boundaries' inhibiting the merging of neighbouring settlements. However, it is considered that the width of the gap between settlements assesses in simple terms the role of the Green Belt preventing merging. The role of 'significant boundaries' is considered thoroughly in the assessment of parcels against criterion 3b for Purpose 3. The assessment method notes for criterion 3b have been amended to include a clearer definition of what constitutes a significant boundary. |
| | Table 1.1 - Green Belt review criteria | The definition of "less significant boundaries" could also include local roads and lanes if "significant boundaries" are only defined as railways, rivers, motorways/ dual carriageway. | The assessment method notes for criterion 3b have been amended to include a clearer definition of what constitutes a significant boundary in relation to Purpose 3: 'The significance of boundaries within and in close proximity to the parcel will be determined by the boundaries' role in inhibiting encroachment of the countryside. This role is defined by the location of boundaries, i.e. boundaries close |

| Respondent | Section | Comment | Response to comments |
|--|---------------------------|---|--|
| | | | |
| | | | to the existing urban edge are more significant than those further away, and the type of boundary: Significant boundary = railway, river, motorway/dual carriageway; Less significant boundary = stream/canal, topography / steep slope.' |
| Cherwell and South Northants Councils | Context for the Review | Paragraphs 1.12 to 1.16 provide some background to the Green Belt review, but it is unclear whether the "exceptional circumstances" required to justify a Green Belt review will be set out in this report, or subsequently in relevant Development Plans. | While the assessment of performance against the GB purposes could contribute to a case for 'de-designating', the relatively poor performance of the land against Green Belt purposes is not, in itself, an exceptional circumstance that would justify release of the land from the Green Belt. There would need to be: |
| | | | Other exceptional circumstances, such as housing, education or employment needs that cannot be met on alternative, non-Green Belt sites. |
| | | | Demonstration that the release of the land would not cause significant harm to the remaining Green Belt (which is where master planning and good design comes in to play). |
| | | | It could indeed be argued that high performing Green Belt should be removed; for example because the Borough want to focus development around railway stations for reasons of sustainability. As such, this study should be seen as only one element of an assessment as to whether land should be deleted from the Green Belt to facilitate development based on exceptional circumstances. |
| | | | In order to protect the robustness and objectivity of the assessment of Green Belt against the purposes, we feel it is important to keep any further assessment work separate. |
| | Methodology | Task 2: Should the primary constraints also include Ancient Woodland and AONBs, or are these not relevant to the | Ancient Woodland and Areas of Outstanding Natural Beauty are not considered primary constraints as some |

| Respondent | Section | Comment | Response to comments |
|------------|-------------|--|--|
| | | | |
| | | study area? | developments may be appropriate within them. |
| | Methodology | Task 5- 4. To preserve the setting and character of historic towns- the criteria seems to be narrowly defined, related only to conservation area designation. Is this because of the character of the towns in the study area? Ordinarily the character and setting of historic towns would be dependent on a range of factors including protection of important views, openness of the surrounding countryside etc. | The assessment against of purpose 4 (to preserve the setting and special character of historic towns) of the Green Belt purposes is proportionate and appropriate to a Green belt review. It assessed the contribution of Green Belt parcels to the setting and special character of a defined list of historic towns agreed by the Steering Group:: Coventry Rugby Bedworth Nuneaton Warwick Kenilworth Royal Leamington Spa Coleshill Stratford-upon-Avon Alcester Henley-in-Arden Studley Topographic mapping is used to inform desk based judgements as to whether land parcels have good intervisibility with the historic core of an historic town, or form a visual backdrop to the core before site visits are undertaken. |

| Respondent | Section | Comment | Response to comments |
|----------------------------------|----------------------------------|--|--|
| | | | |
| | Reporting | Will the findings of the Final Report set out the assessment of the "broad areas" of Green Belt in addition to the individual parcels? | Yes. |
| Lichfield District Council | Consultation | Lichfield District Council is disappointed by the very short timescale which has been provided for a response to be made, particularly given that this is being treated as a formal Duty to Co-operate matter. | Noted. |
| | Review Stages | Why is the review being split in to two parts with North Warwickshire and Stratford upon Avon being considered at a later date? This is not explained. What are the timescales for each stage? | North Warwickshire Borough Council's Local Plan has recently been adopted and Stratford District Council's Core Strategy is at examination. Consequently, this Study will inform the future review of their respective Plans. Consequently, it is intended to carry out Stage 2 to cover these two local authorities towards the end of 2015. |
| | Review Purpose and Timescales | What is the purpose of this review, and what planning period is it intending to cover? Is it informing the development and progression of the emerging Local Plans (the stage 1 authorities) listed in paragraphs 1.17 to 1.23? How does this tie in with the other Local Plans in the study area (e.g. North Warwickshire's adopted Local Plan). The status of the Stage 2 authorities Local Plans needs to be explained. | The review determines whether the existing Green Belt within the study area meets the purposes set out in the NPPF. The review informs the plan-making processes of all Local Authorities involved, complementing separate reviews of housing capacity, employment land, infrastructure needs and retail needs. The review does not identify land for removal from Green Belt; its role is not to find the necessary exceptional circumstances for alterations to these designations, but to provide evidence on the relative performance of land parcels against the Green Belt purposes. Should the Local Authorities conclude that there are exceptional circumstances for making alterations to the existing Green Belt boundaries, these changes, including any allocations of land for development, will be taken forward through their respective Local Plan-making processes. |

| Respondent | Section | Comment | Response to comments |
|------------|-------------|--|---|
| | | | |
| | Broad Areas | Paragraph 1.38 states 'these broad areas of Green Belt are assumed to be likely to make a considerable contribution to the Green Belt purposes as they represent the main 'body' of the Green Belt, rather than land at the edges'. The reasoning for this needs to be made clear: are all the plans at stage 1 sufficiently advanced to be able to justify this spatial, settlement focused approach to the distribution of development? How are longer term issues to be considered in this context including the consideration of potential options for the Birmingham / GBSLEP housing 'overspill' issue? How will the review be applied to the Plans for the 'stage 2' authorities? Whilst Lichfield District Council is supportive of the approach of assessing all of the Green Belt in the study area, more locally applicable strategic context needs to be provided. | Given the strategic nature of the Green Belt designation, broad areas away from the urban edge can be expected to make a considerable contribution. If a local authority's spatial strategy focuses on larger urban extensions or new settlements, the case would need to be made for an incursion into a broad area and exceptional circumstances demonstrated. |
| | Broad Areas | Whilst Lichfield District Council understands and supports the principle of looking at some areas in more detail than others (although the context needs to explained), the outcome of the 'broad brush' reviews needs to have a mechanism built in to allow for further, more detailed review to be undertaken once the outcome of the broad brush assessment is complete. This enables flexibility to be built-in, thus not precluding or pre-determining options which may need to be considered in the light of emerging long term strategic growth needs in the wider region. Local Plans are being required by Planning Inspectors via their EiPs to include provision for early review of Plans should these local authorities be required to take additional growth and new Green belt reviews should reflect this possibility. | The Joint Green Belt Review does not preclude detailed assessment on broad areas. More fine grain assessments could be undertaken of broad areas, as and when development options by individual local authorities are considered – in order to minimise harm to the rest of the Green Belt. |